



## ELEVATION

NORTH EAST EXISTING ELEVATION

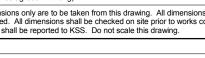
1 : 500


25

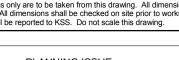
Revisions


All rights reserved. KSS asserts its rights under the Copyright, Designs and Patents Act 1988. (Unless otherwise agreed in writing). Figured dimensions only are to be taken from this drawing. All dimensions are in millimeters unless otherwise stated. All dimensions shall be checked on site prior to works commencing. Any discrepancies shall be reported to KSS. Do not scale this drawing.

P01 23.06.16 PLANNING ISSUE







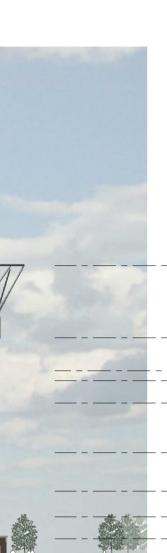




AE PY







## +48.570 m FFL 07

+39.011 m FFL 06 +34.645 m FFL 05A +33.345 m FFL 05

+30.370 m FFL 04A

 $\sim$ 

+18.725 m FFL 03

PLANNING Client

NOTES

KEY PLAN

KEY

To be read in conjunction with the following drawing series: 001,010,020,110,120,200,300,800.

2

 $\boldsymbol{k}$ 

Development Boundary


Site Ownership Boundary

RFU

Project TWICKENHAM STADIUM EAST STAND EXTENSION

N°s

Drawing title **EXISTING ELEVATION 1** 



 London
 Sevenoaks
 KI
 10.06.16

 1 James Street
 7 Blighs Walk
 Sevenoaks TN13 1DB
 KI
 10.06.16

 1 James Street
 7 Blighs Walk
 Sevenoaks TN13 1DB
 Checked by
 Date checked

 1 James Street
 F+44(0)20 7907 2222
 F+44(0)1732 467 841
 Checked by
 Date checked

File ref East Stand Extension Drawn by Date drawn ΡY 10.06.16

Revision

P01

Drawing number

030

Scale at A1 1 : 500

Project number 15735

+23.825 m FFL 04)  $\underline{\phantom{a}}$ +15.325 m FFL 02A +12.435 m FFL 02 +9.372 m FFL 01