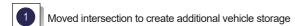




Measures to Improve Traffic



Improved sliplane for left turn into Lower Richmond Road

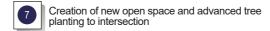
Additional left turn lane onto A316

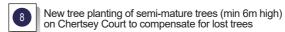
Measures to Improve Cycle Connections and Landscape



Improved provision for cycle connection between existing cycleway (A316) and Lower Richmond Road

6 Retained existing carpark





New 2m high acoustic wall on Chertsey Court corner

Project Details

Figure Title

Figure Ref
Date
File Location

WIE10667-101: Stag Brewery, Mortlake

Figure 4.6: July 2017 Chalker's Corner Option

WIE10667-101_GR_ES_4.6A 2018

\\s-Incs\wiel\projects\wie10667\101\graphics\es\issued figures

www.watermangroup.com

Source: Gillespies





© WATERMAN INFRASTRUCTURE & ENVIRONMENT

Reproduced from the Ordnance Survey maps with the permission of the Controller of Her Majesty's Stationery Office,© Crown copyright, Waterman Infrastructure & Environment, Pickfords Wharf, Clink Street, London SE1 9DG. Licence number LAN1000628.

Figure 5.1: Location of Proposed Buildings within the Stag Brewery component of the Site

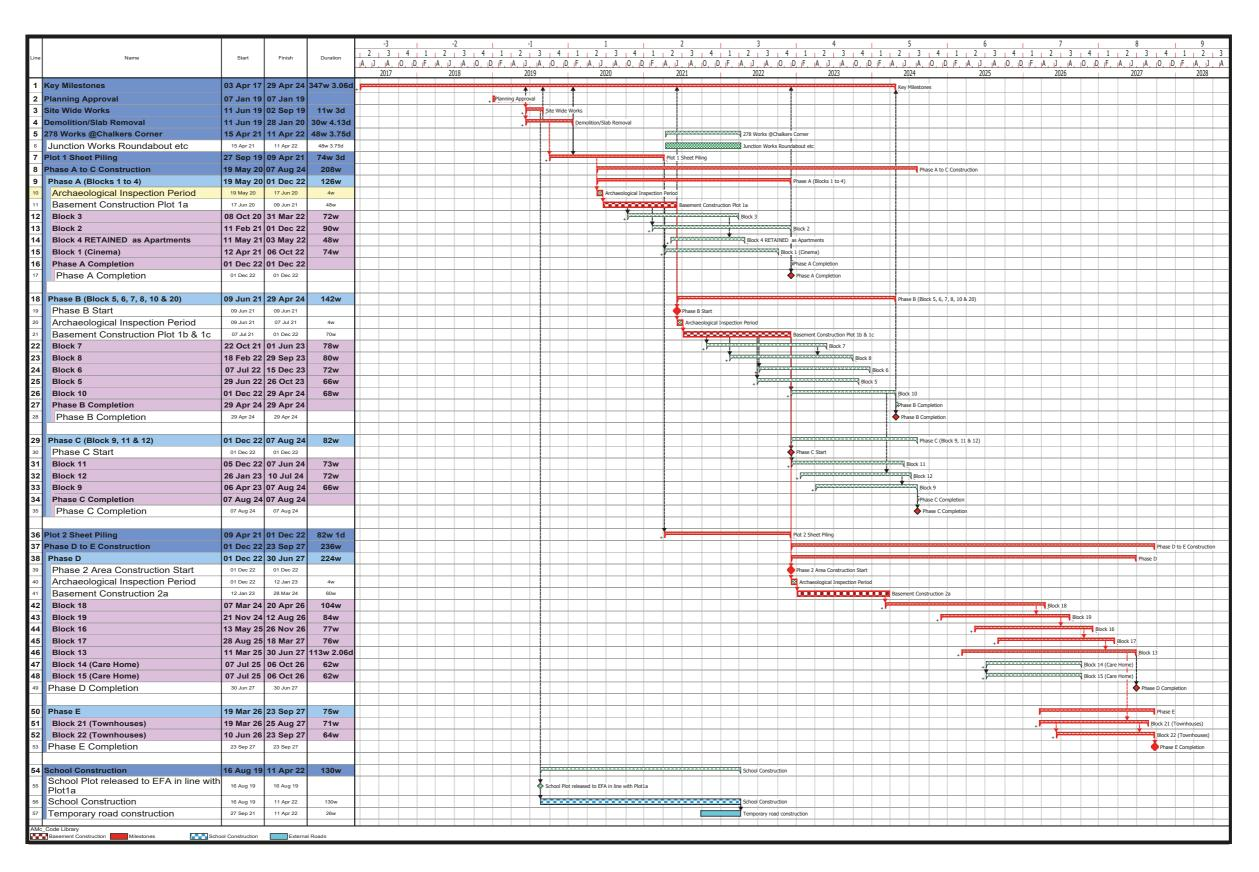
Figure Ref Date

File Location

WIE10667-101_GR_ES_5.1A

 $\verb|\scale=| loss| wielloof of the continuous of$





WIE10667-101: Stag Brewery, Mortlake

Figure Title

Figure 6.1: Key activities associated with the Works

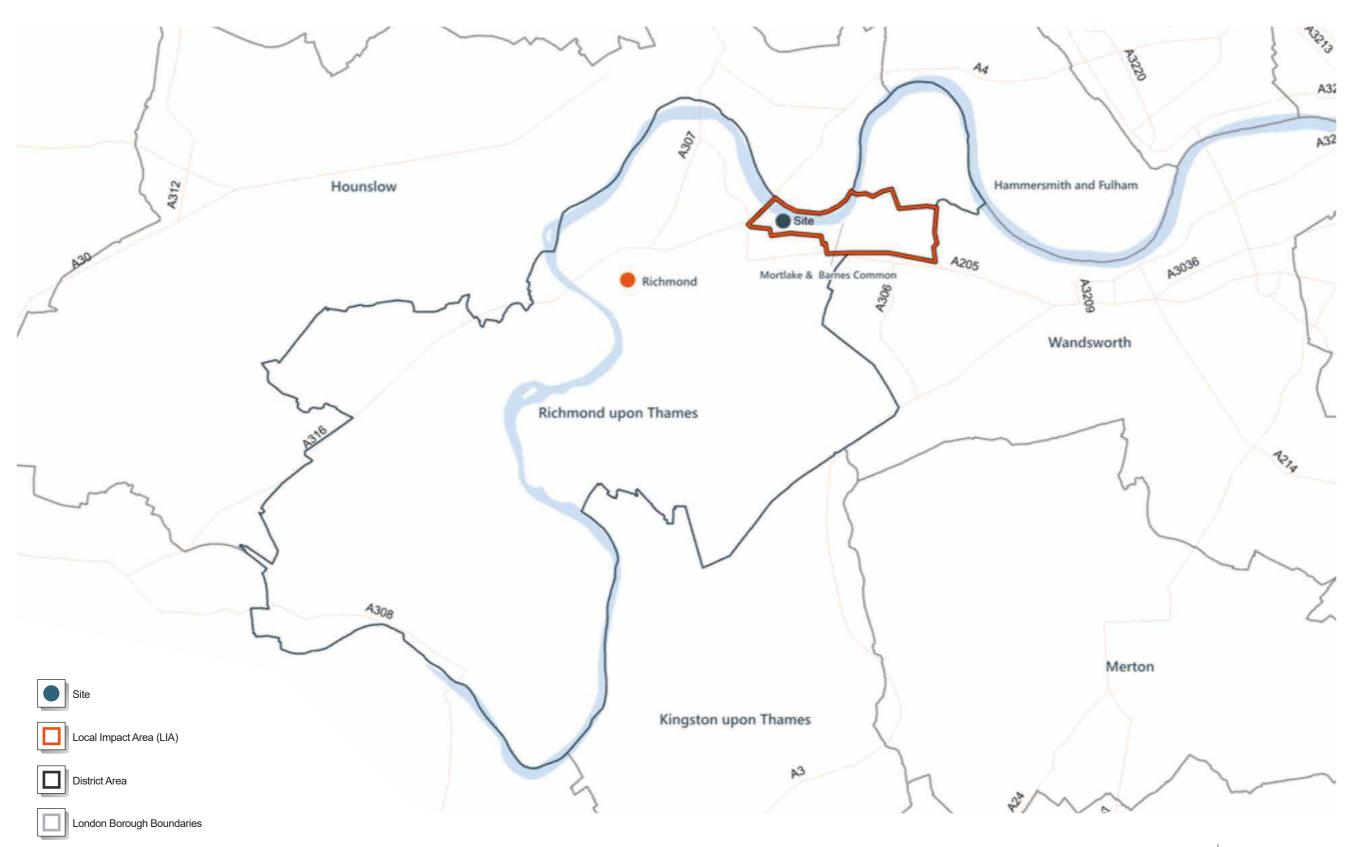
Figure Ref Date File Location

WIE10667-101 GR ES 6.1A

2018

Reproduced from the Ordnance Survey maps with the permission of the Controller of Her Majesty's Stationery Office, © Crown copyright, Waterman Infrastructure & Environment, Pickfords Wharf, Clink Street, London SE1 9DG. Licence number LAN1000628.





WIE10667-101: Stag Brewery, Mortlake

Figure Title

Figure Ref Date

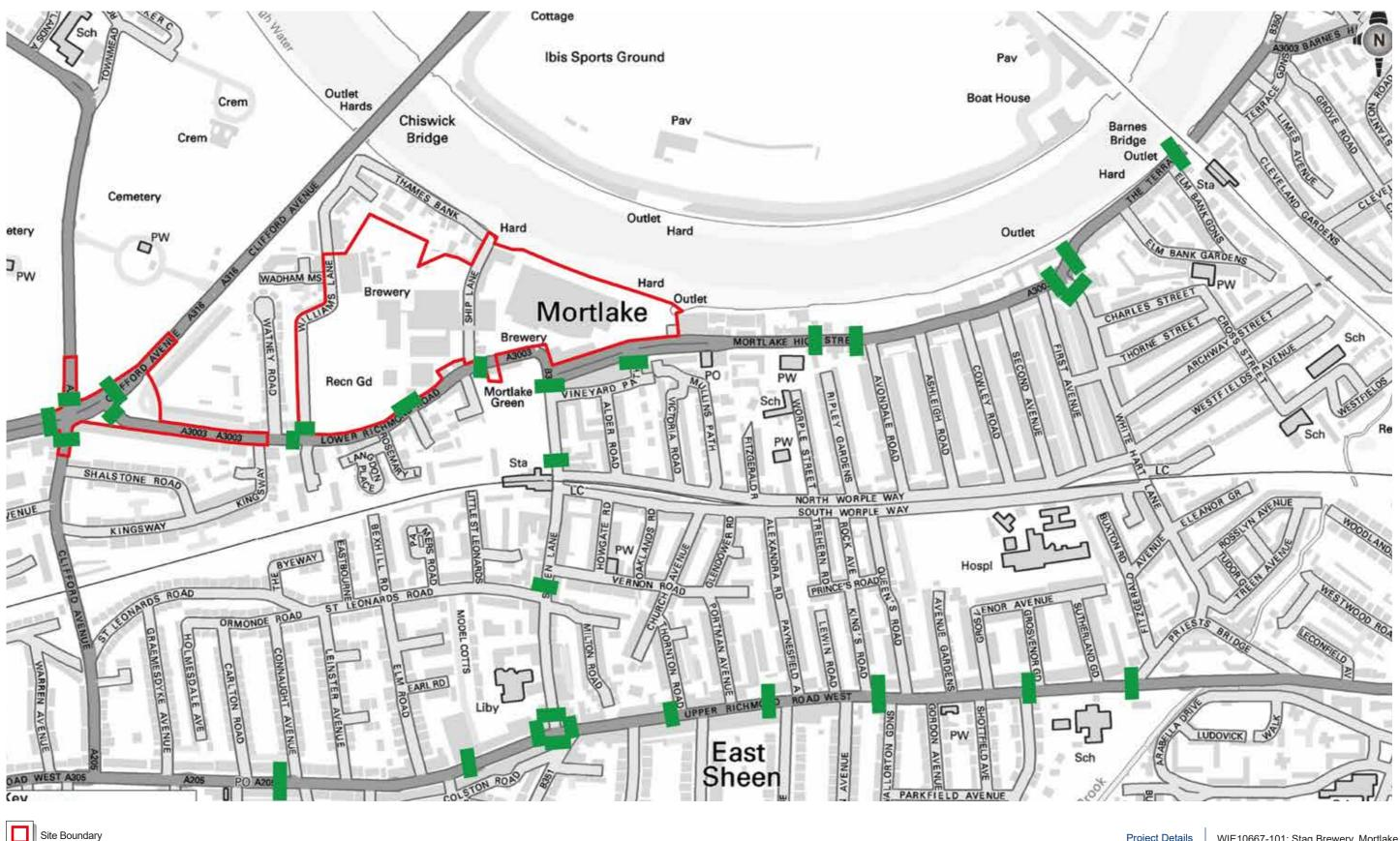
File Location

Figure 7.1: 'Areas' for the Purpose of the Socio-economic Assessment

WIE10667-101_GR_ES_7.1A

 $\label{thm:local-wiell} $$ \sc = 10667\101\graphics\es\sc = 10667\101\graphics\es\sc = 10667\end{\engline} $$ \sc = 10667\endd{\en$





Crossings

Railway Station

Source: Peter Brett Associates LLP (PBA)

© WATERMAN INFRASTRUCTURE & ENVIRONMENT

Project Details

Figure Title

Figure Ref

Date

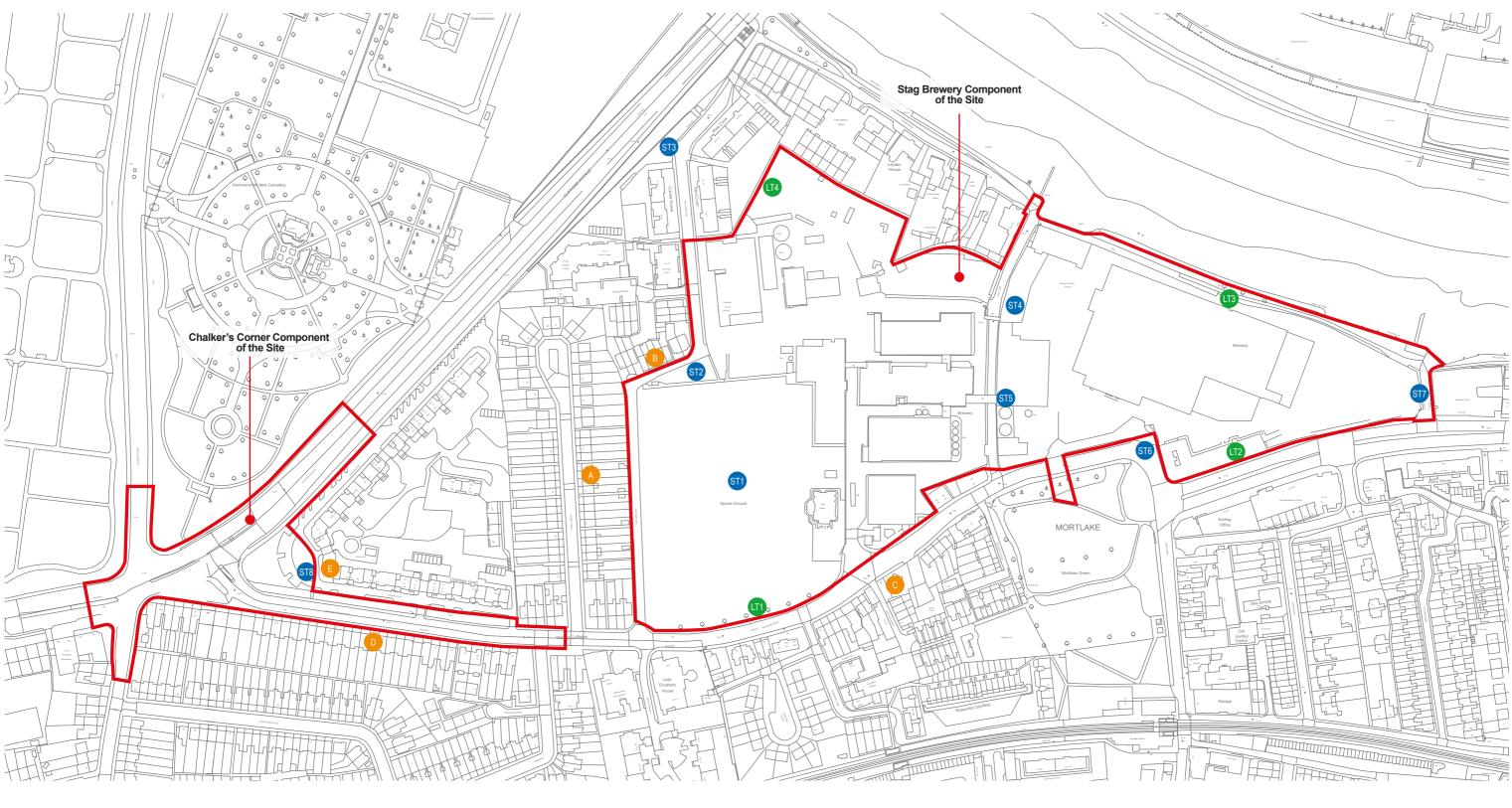
File Location

WIE10667-101: Stag Brewery, Mortlake

Figure 8.1: Location of Pedestrian Crossing Points

WIE10667-101_GR_ES_8.1A











Long Term Noise Monitoring Locations



A Noise Sensitive Receptor



Short Term Noise Monitoring Locations

Project Details

Figure Title

Figure Ref

Date

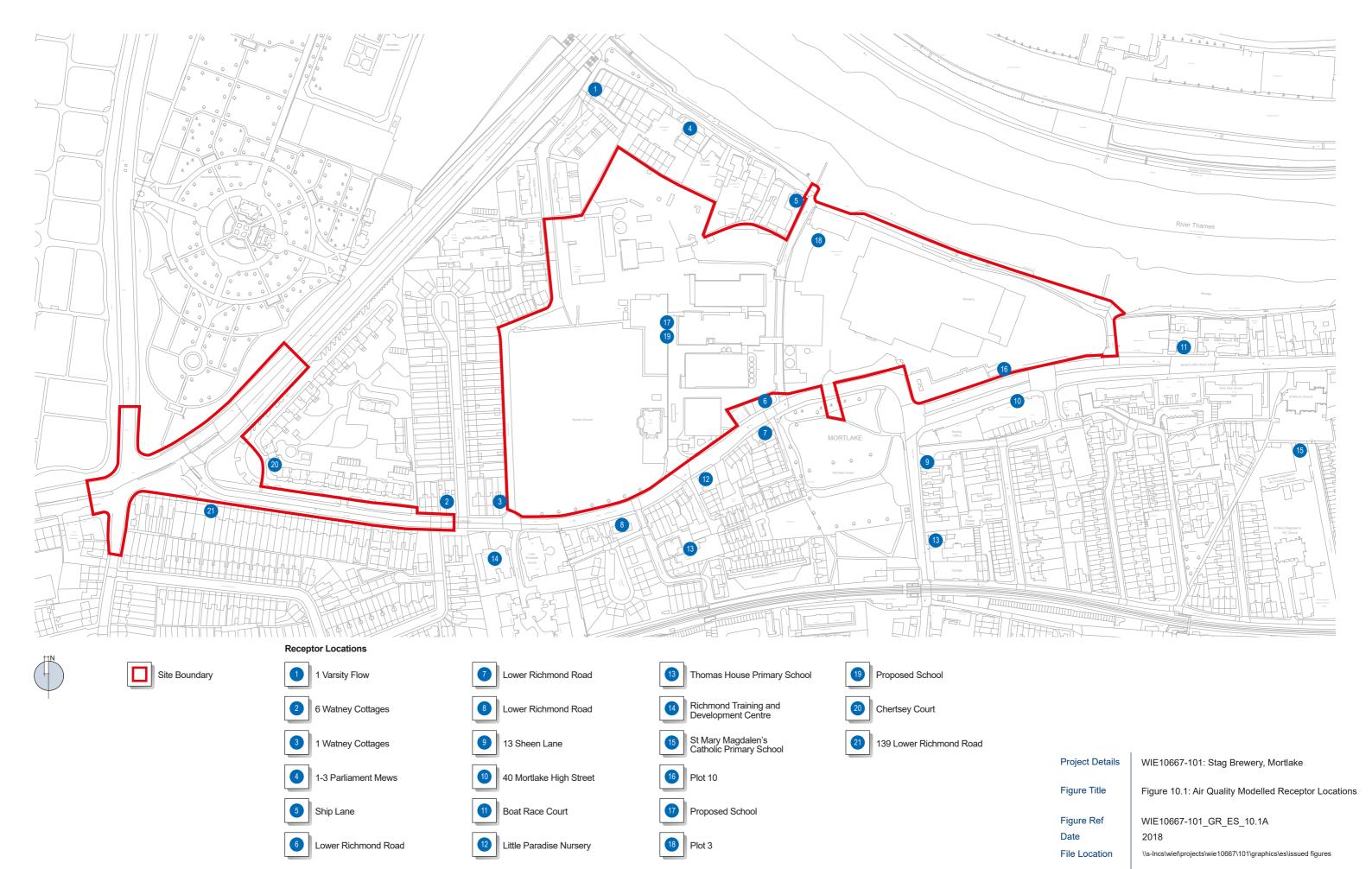
Figure 9.1: Noise Monitoring and Sensitive Receptor Locations

WIE10667-101_GR_ES_9.1A

File Location

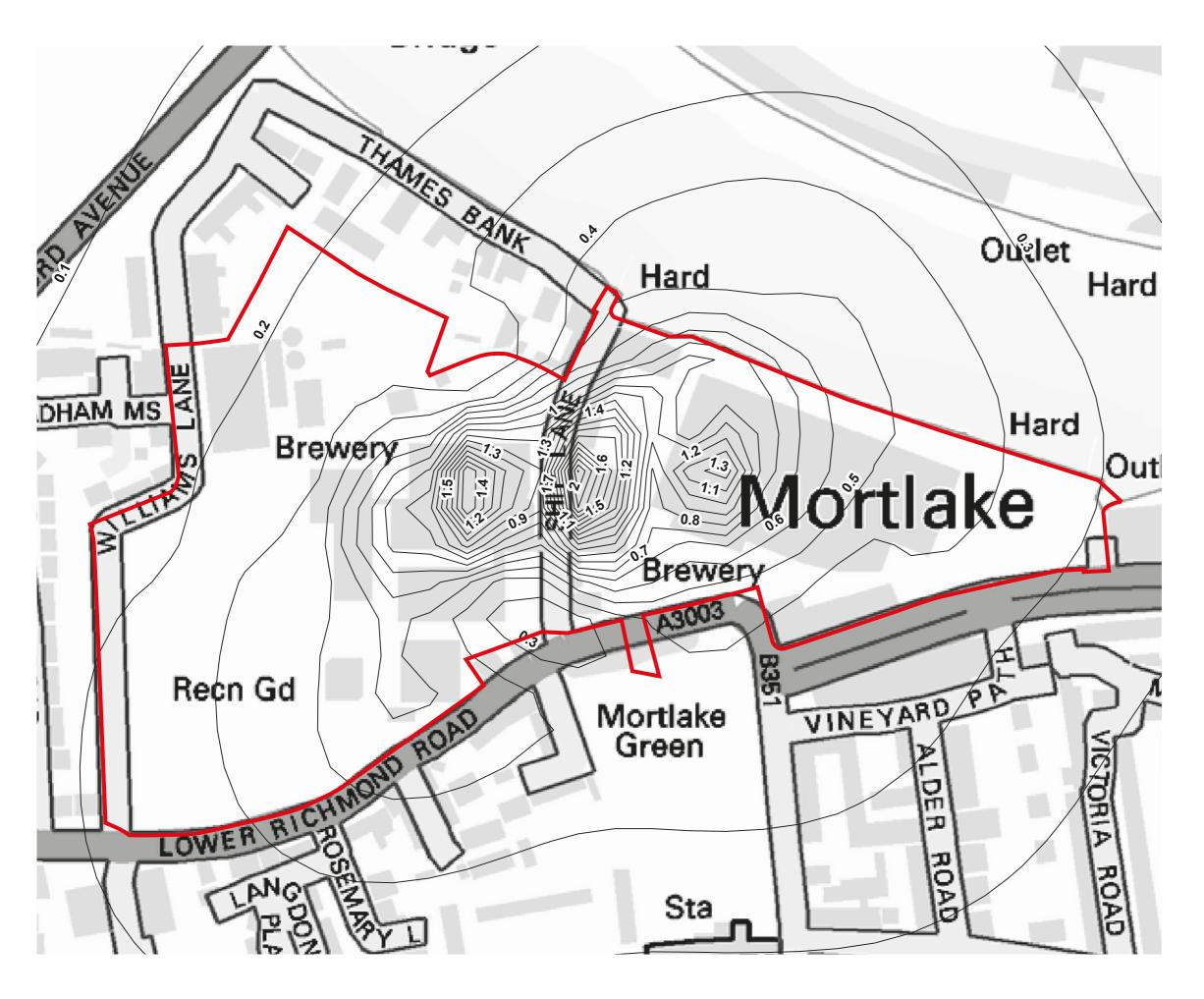
WIE10667-101: Stag Brewery, Mortlake











WIE10667-101: Stag Brewery, Mortlake

Figure Title

Figure Ref Date

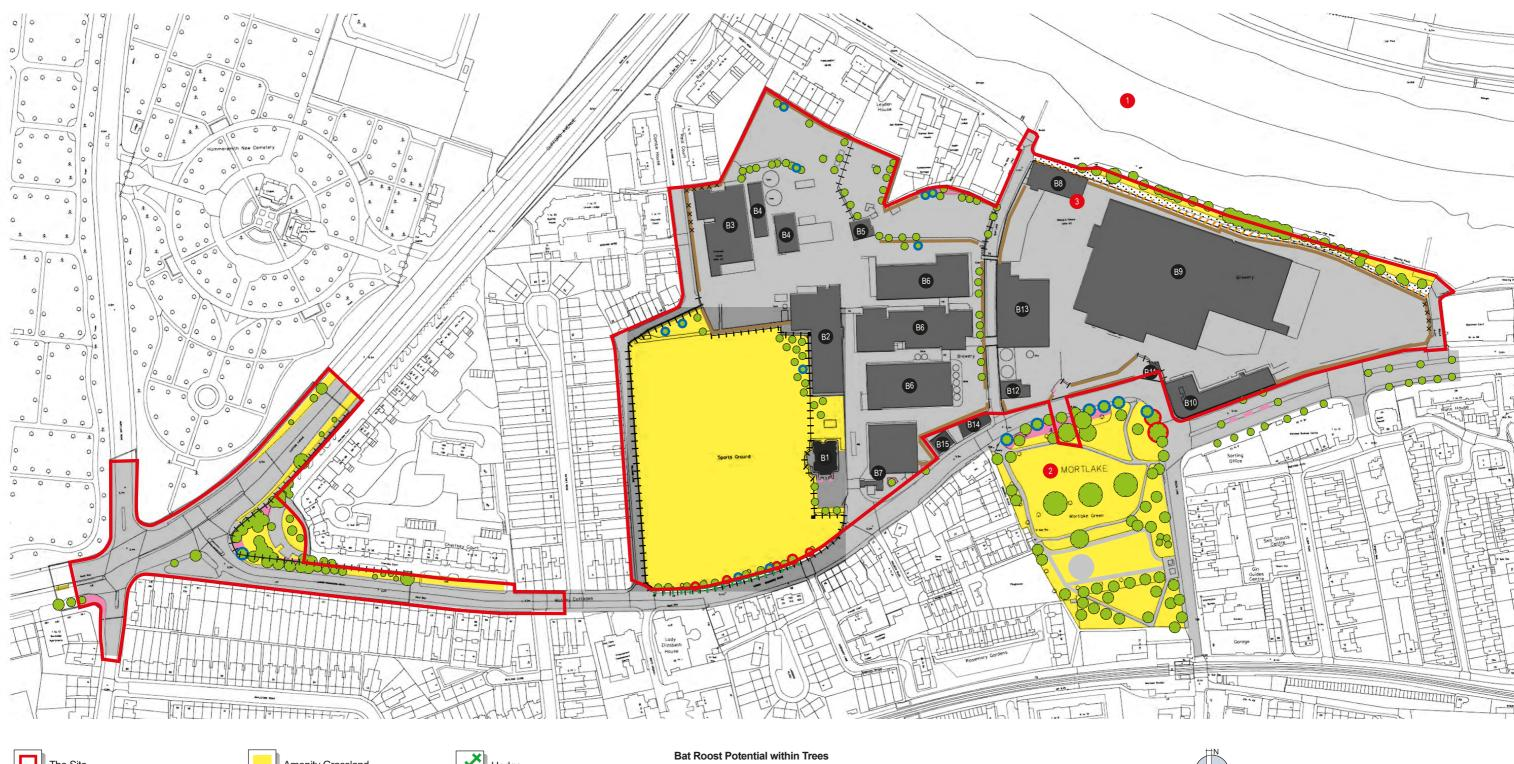
File Location

WIE10667-101_GR_ES_10.2A 2018

Figure 10.2: Energy Centre NO2

\\s-Incs\wiel\projects\wie10667\101\graphics\es\issued figures









Building with Building Numbers



Hardstanding



Ornamental Planting



Bare Ground



Amenity Grassland



Ephemeral



Scattered Tree











Tall Ruderal Vegetation



Target Note



Negligible Potential



Low Potential



Moderate Potential



Project Details

Figure Title

Figure Ref Date

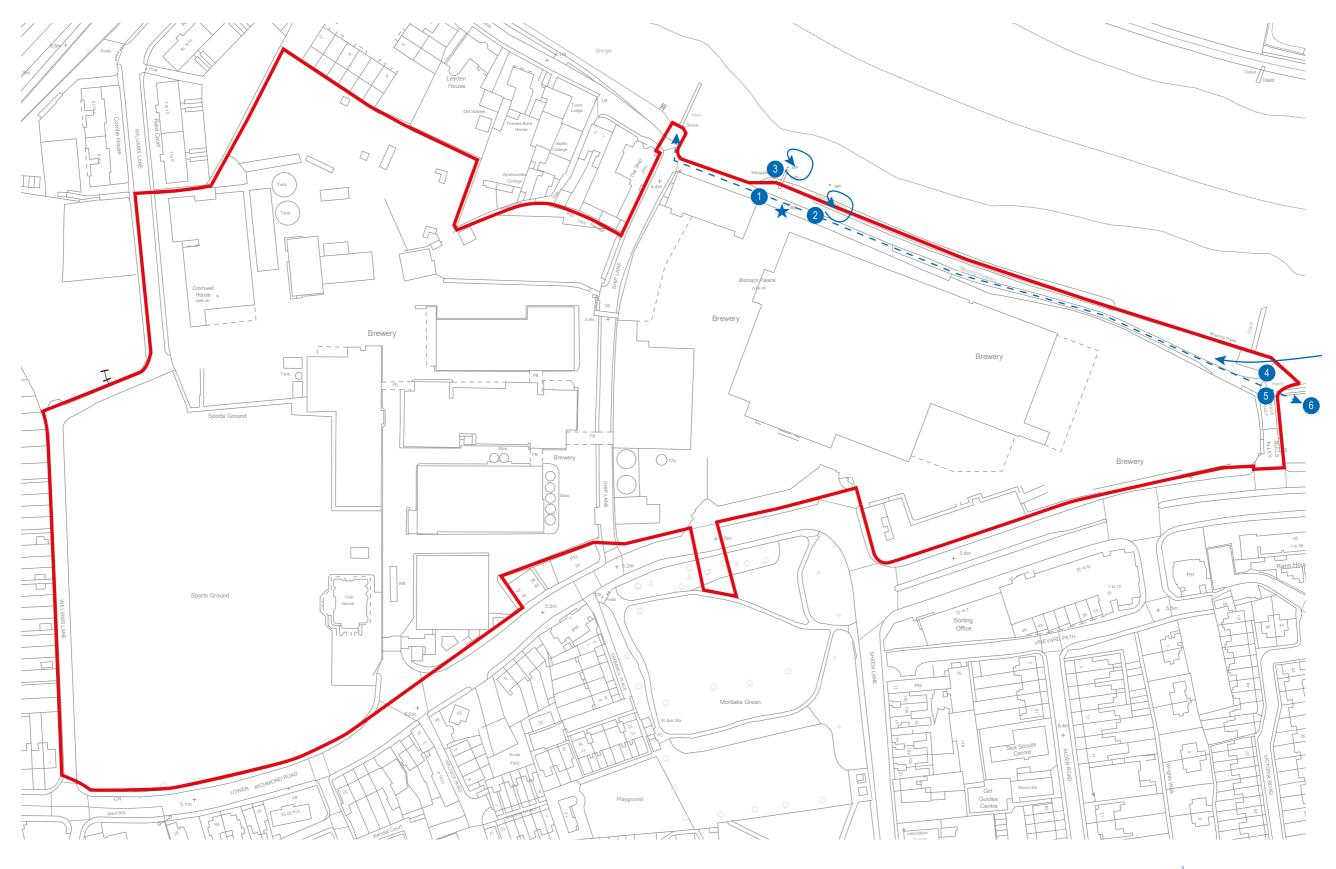
File Location

WIE10667-101: Stag Brewery

Figure 13.1: Habitat Features Plan

WIE10667-101_GR_ES_13.1A











Location of Automated Bat Detector

Bat Activity Transect



Bat Registration



Bat Flight Path



Figure Title

Figure Ref Date

File Location

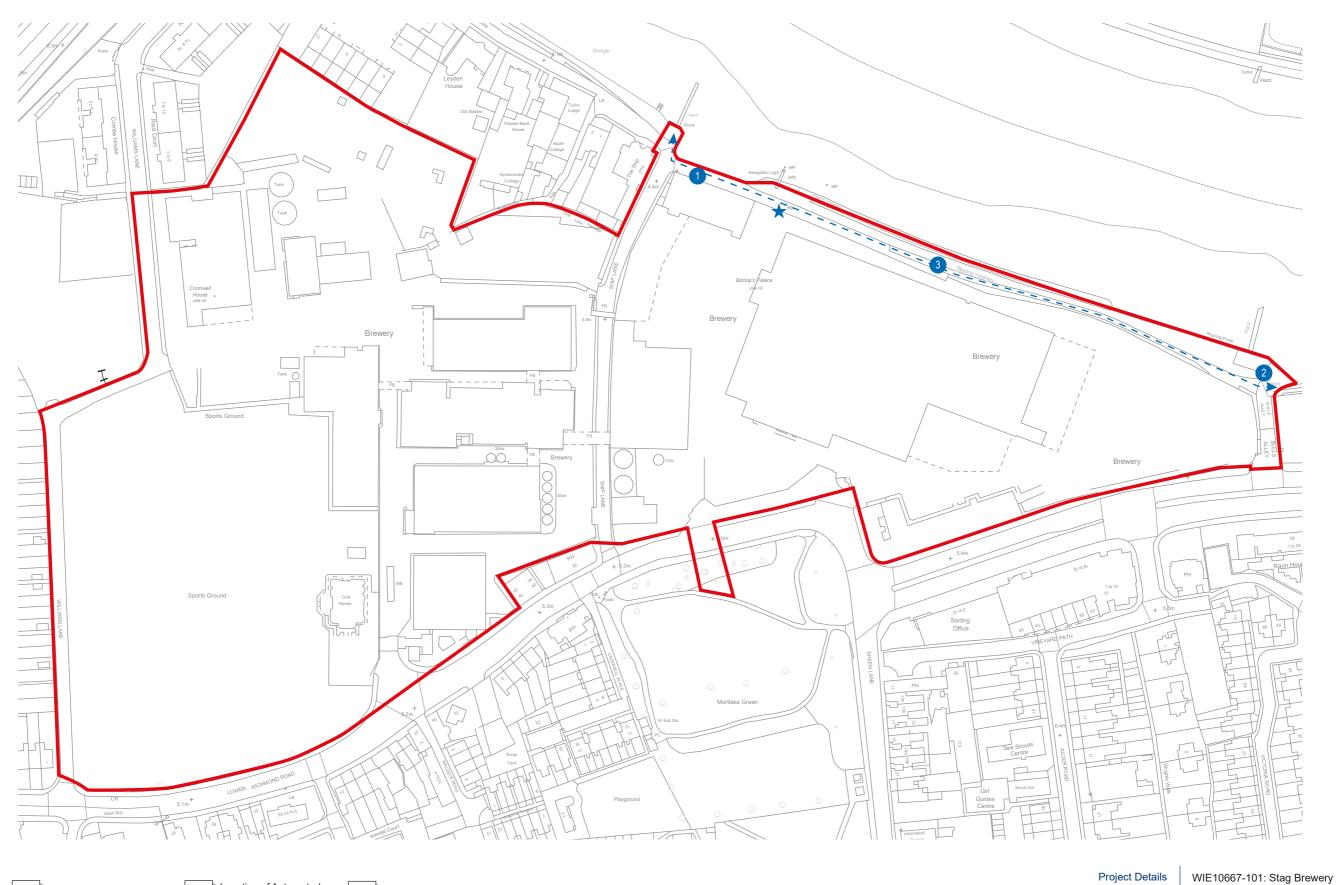
WIE10667-101: Stag Brewery

Figure 13.2: Results of the Evening Bat Activity Survey 13/07/17

WIE10667-101_GR_ES_13.2A

\\s-Incs\wiel\projects\wie10667\101\graphics\es\issued figures











Location of Automated Bat Detector





Bat Registration

Project Details

Figure Title

Figure Ref Date

File Location

Figure 13.3: Results of the Dawn Bat Activity Survey 08/08/17

WIE10667-101_GR_ES_13.3A











Location of Automated Bat Detector



Bat Registration





Bat Activity Transect



Bat Flight Path

Project Details

Figure 13.4: Results of the Evening Bat Activity Survey 04/09/17

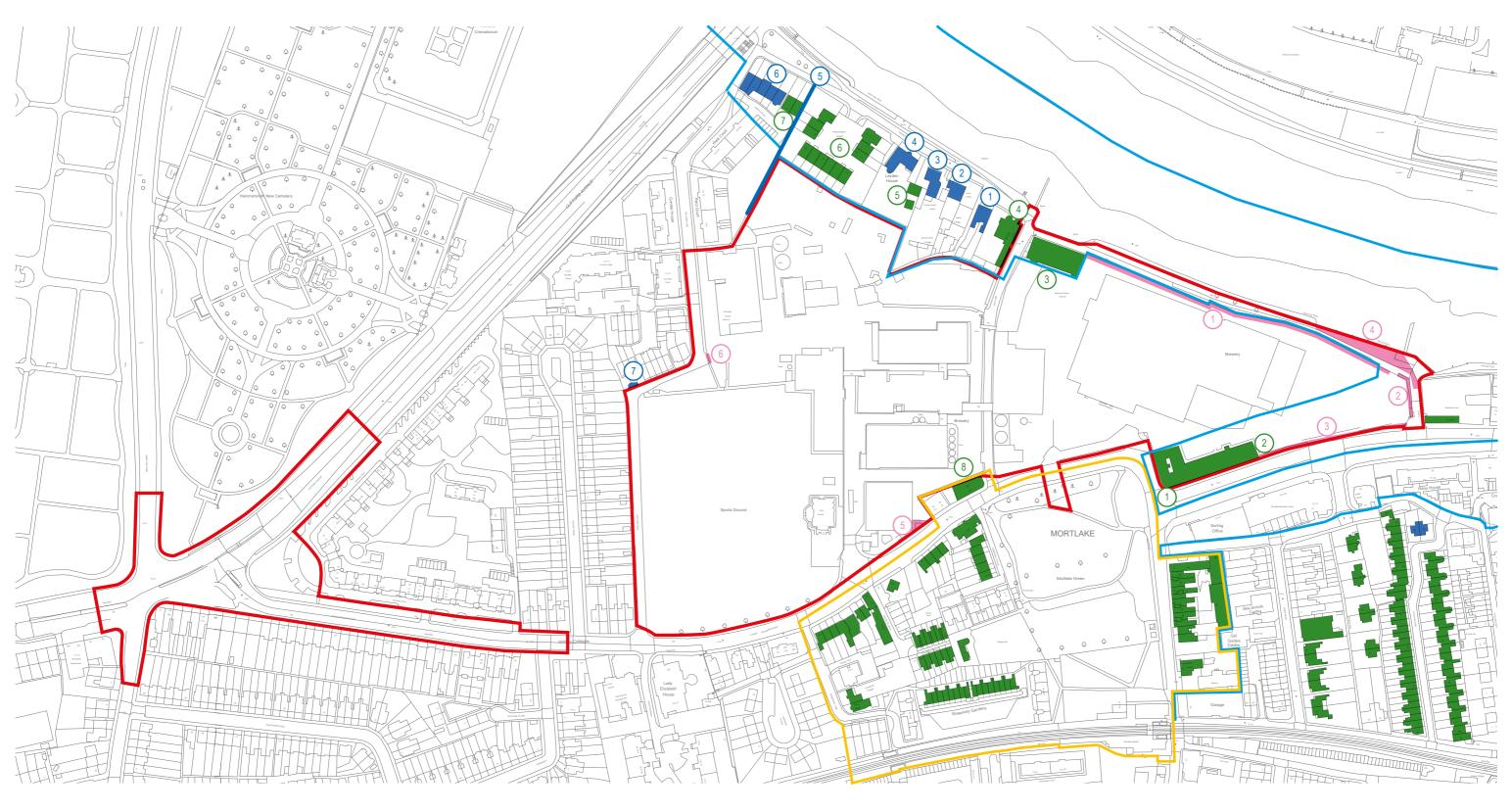
Figure Ref Date

Figure Title

File Location

WIE10667-101_GR_EC_13.4A









The Site



Mortlake Conservation Area



Mortlake Green Conservation Area



Buildings of Townscape Merit

- The Former Hotel Building
 The Former Bottling Building
 The Maltings Building
 The Ship Public House
 The Old Stables

- 1-14 Parliament Mews
- 6 and 7 Thames Bank
- 8. The Jolly Gardeners Public House



Grade II Listed Buildings

- Thames Cottage
 Tudor Lodge
 Thames Bank House
 Leyden House
 Garden Wall to east of 1-8 Riverside House and extending behind 1-24 Reid Court
- Riverside House
 Gateway, formerly to Cromwell House



Non-Designated Heritage Assets

- Northern Boundary Walls
 Eastern Boundary Walls
 Southern Boundary Walls
 Railway Tracks, Granite Paving and River Moorings
 Memorials
- 6. Historic Gates

Project Details

WIE10667-101: Stag Brewery, Mortlake

Figure Title


Figure 15.1: Heritage Asset Site Plan

Figure Ref Date

WIE10667-101_GR_ES_15.1A

File Location





Configuration 1: The existing Site with existing surrounding buildings - View in the Wind Tunnel (from the south)



Configuration 1: The existing Site with existing surrounding buildings - View in the Wind Tunnel (from the south)



Configuration 2: The Development with existing surrounding buildings - View in the Wind Tunnel (from the south)



Configuration 2: The Development with existing surroundings buildings - View in the Wind Tunnel (from the south)

WIE10667-101: Stag Brewery, Mortlake

Figure Title

Figure 17.1: Photographs of the Wind Tunnel Test Models

Figure Ref Date

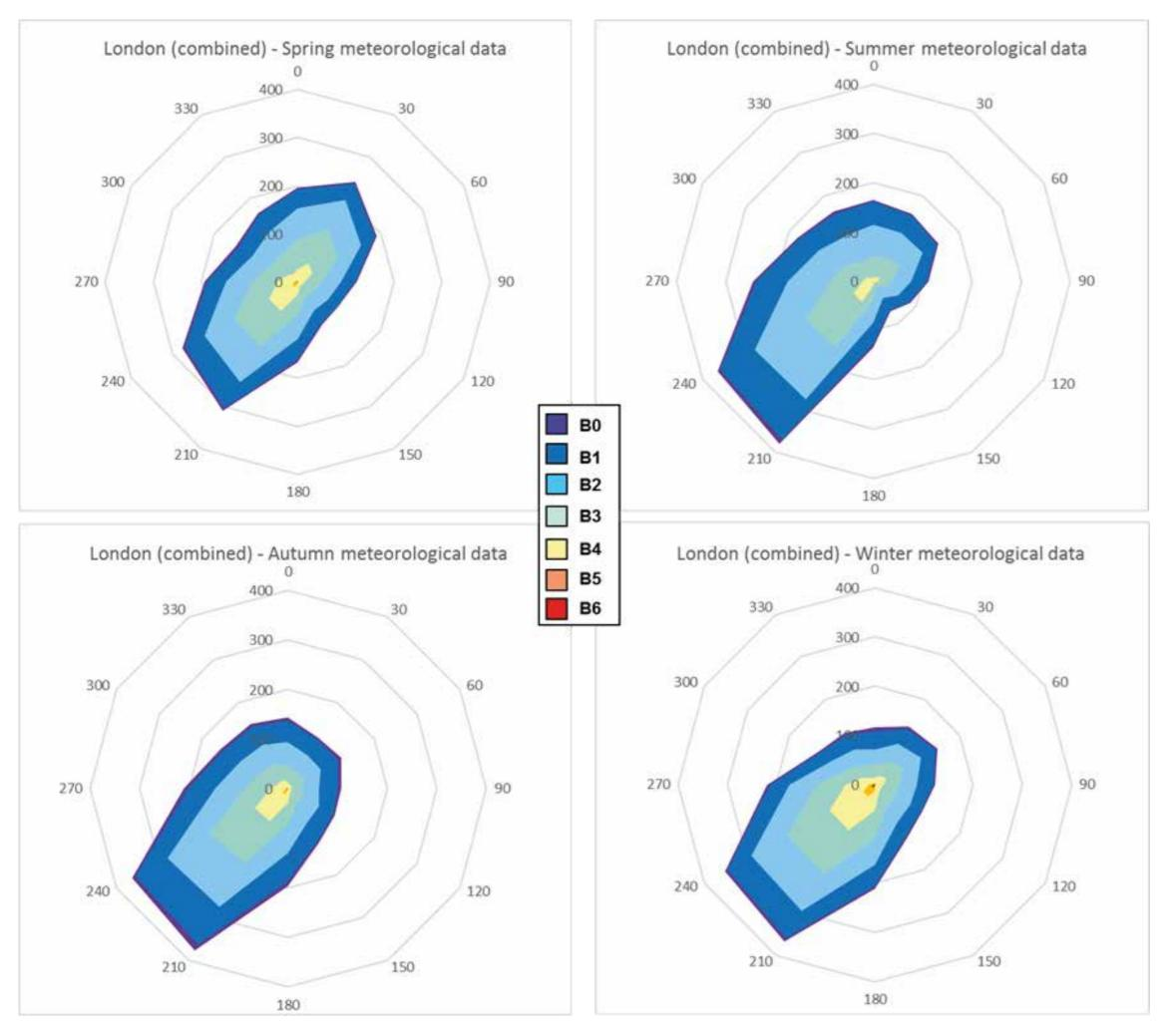
File Location

20.0

\\s-Incs\wiel\projects\wie10667\101\graphics\es\issued figures

Source: RWDI.

WIE10667-101_GR_ES_17.1A





© WATERMAN INFRASTRUCTURE & ENVIRONMENT

Reproduced from the Ordnance Survey maps with the permission of the Controller of Her Majesty's Stationery Office,© Crown copyright, Waterman Infrastructure & Environment, Pickfords Wharf, Clink Street, London SE1 9DG. Licence number LAN1000628.



Radial axis indicates the hours for which the stated Beaufort Range is exceeded

Project Details

Figure Title

Figure Ref Date

File Location

WIE10667-101: Stag Brewery, Mortlake

Figure 17.2: Seasonal Wind Roses for London Combined (in Beaufort Force)

WIE10667-101_GR_ES_17.2A