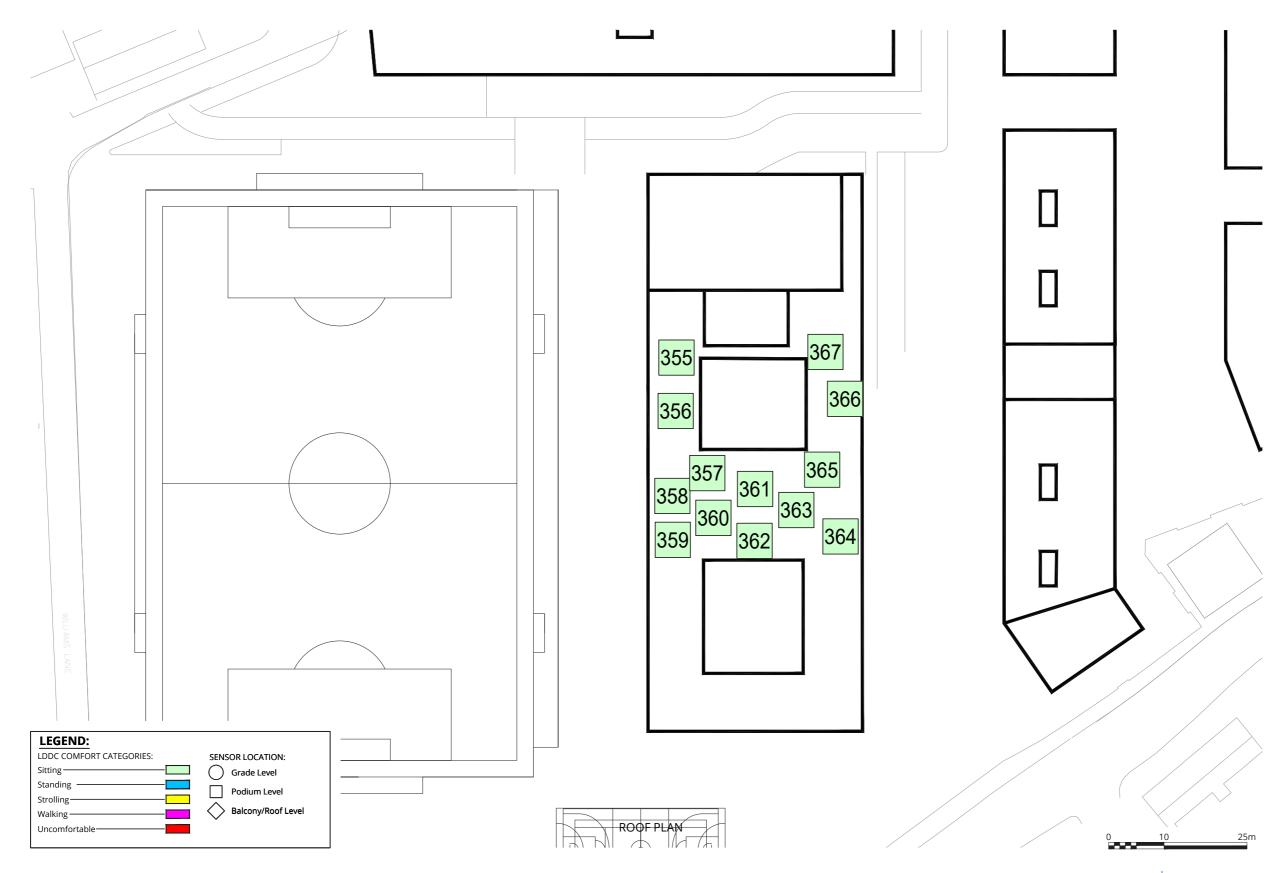




Project Details WIE10667-101: Stag Brewery, Mortlake Figure 17.9: Configuration 2 - The Development with existing surrounding buildings (Balconies and Roof View, Summer Season) Figure Title Figure Ref WIE10667-101_GR_ES_17.9A Date 2018 File Location \\s-Incs\wiel\projects\wie10667\101\graphics\es\issued figures



∿∕aterman

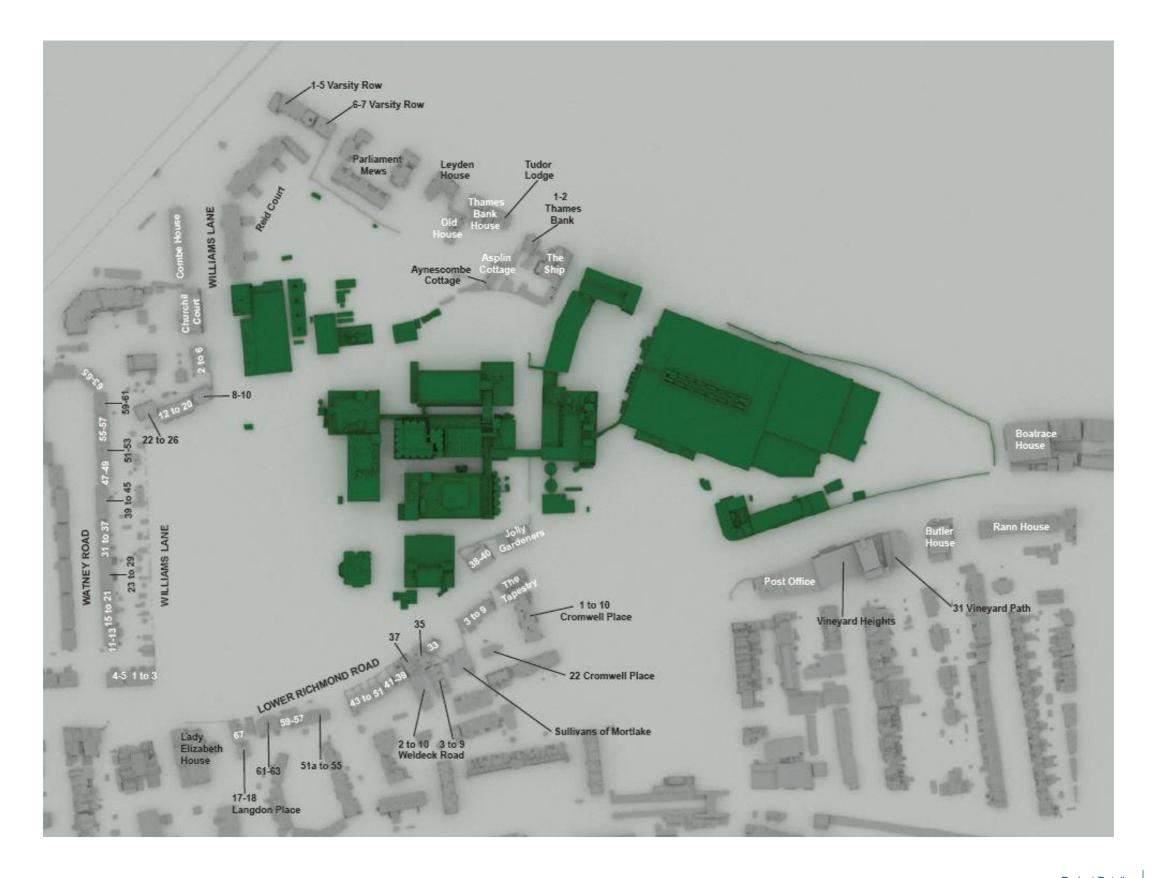
Project Details Figure Title

Figure Ref Date File Location

WIE10667-101: Stag Brewery, Mortlake

Figure 17.10: Configuration 2 - The Development with existing surrounding buildings (School Roof, Summer Season)

WIE10667-101_GR_ES_17.10A 2018 \\s-Incs\wiel\projects\wie10667\101\graphics\es\issued figures







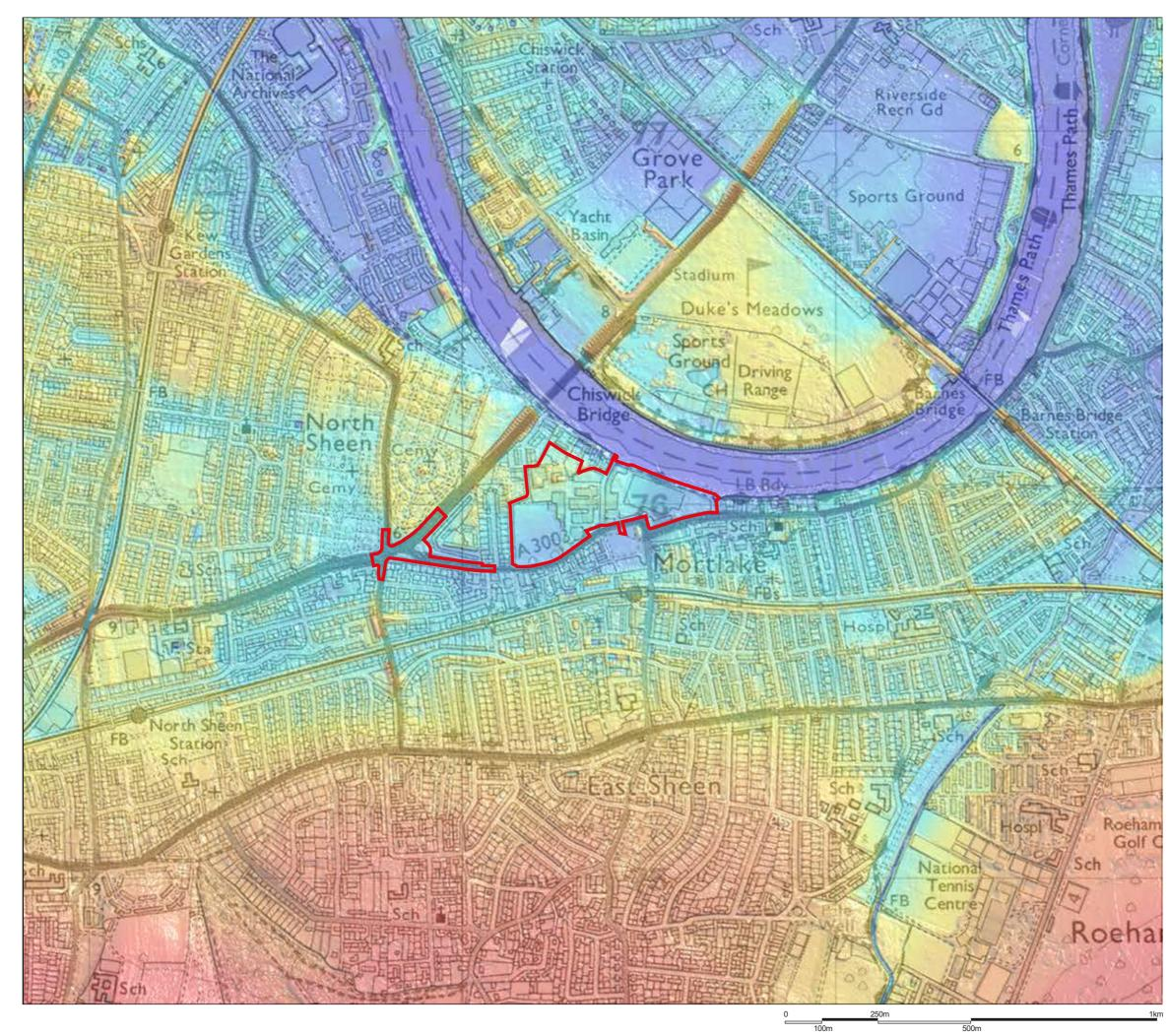
Project Details Figure Title Figure Ref

Date File Location

WIE10667-101: Stag Brewery, Mortlake

Figure 18.1: Potentially Sensitive Daylight, Sunlight and Overshadowing Receptors

WIE10667-101_GR_ES_18.1A 2018 \\s-Incs\wiel\projects\wie10667\101\graphics\es\issued figures







Elevation (m AOD)





Project Details

Figure Title

Figure Ref Date File Location WIE10667-101: Stag Brewery, Mortlake

Figure 16.1: Terrain Analysis of the Site and Surrounds

WIE10667-101_GR_ES_16.1A 2018

\\s-Incs\wiel\Projects\WIE10667\101\Graphics\es\issued figures