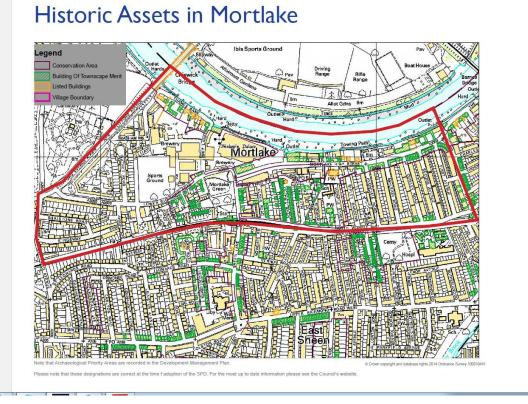
## Photo Album

by Anthony Coumidis Director Dovecote Gardens





Plan from Mortlake Village SPD



## Montessori nursery School - Parking along North Worple Way



Image of monopole 5G mast obtained from EE website. Streetlight Circa 5m - Mast 3 X height of street light.




View from Dovecote Gardens Flat Number 11



View from corner of Avondale Rd & North Worple Way (NWW)





Views from North Worple Way - looking West



View from NWW looking back at Dovecote Gardens



View from NWW looking East



View from pedestrian bridge over tracks looking towards bus Depot





View from SWW towards Bus Depot - existing street furniture unobtrusive and below height of surrounding buildings



Dovecote Gardens & bus depot from junction of Avondale Rd & North Worple Way



Dovecote Gardens & bus depot from junction of Avondale Rd & North Worple Way




View of Dovecote Gardens from junction of South Worple Way & Queens Road



View of Dovecote Gardens & bus depot from footbridge



View from North Worple Way looking from the West at Dovecote Gardens



White Hart Lane crossing



View of White Hart Lane crossing from North Worple Way



View of White Hart Lane crossing from footbridge



Old Bus Depot

 Pavement/ waiting area to be allocated for EE equipment Previously proposed green mast 15mt

New proposed brown mast — 12.5mt



View of Bus Depot including existing bus stop