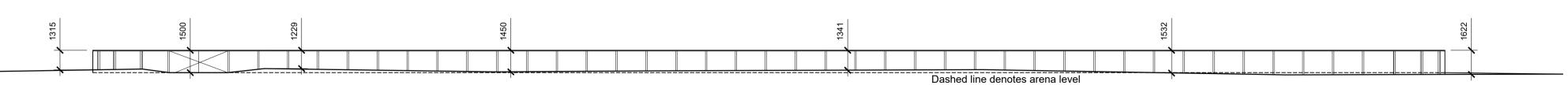
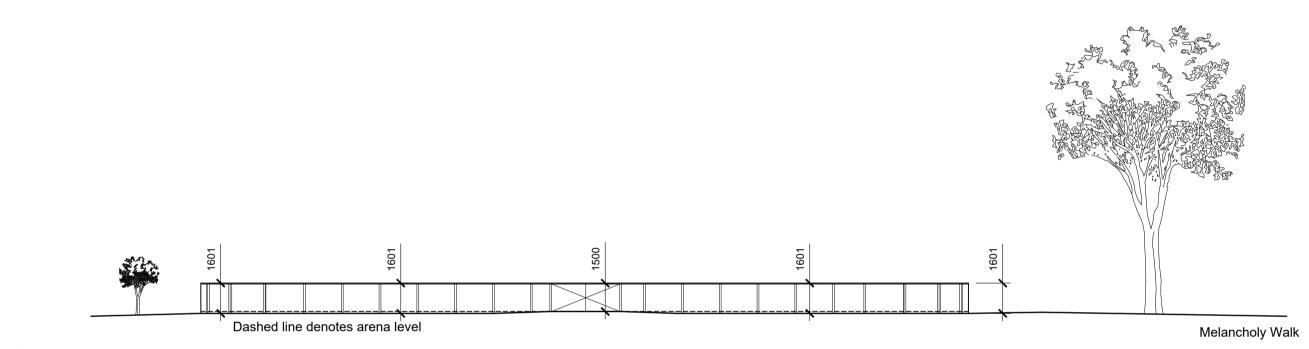


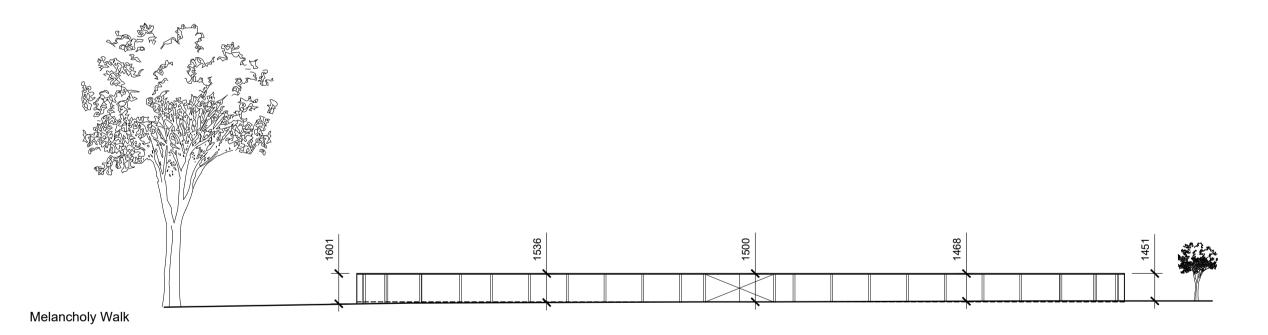
1. Proposed West Elevation, from Melancholy Walk 1:200



2. Proposed East Elevation, from Polo Club 1:200



3. Proposed North Elevation 1:200



4. Proposed South Elevation 1:200

All boundaries, dimensions and levels are to be checked on site before construction and any discrepancies are to be reported to the Architect.
 Drawings may be scaled from for planning purposes.
 Drawings not supplied in paper format by Will Aust Architecture may not to be to the scale indicated in the size box.
 This drawing is copyright and may not be reproduced or used for any purpose other than that intended without the prior written agreement of the Architect.
 S. Any parts of the drawing based on ordnance survey maps are executed with the sanction of the controller of H.M. Stationery Office: Crown Copyright Reserved.





WILLAUSTARCHITECTURE

162 Julian Road West Bridgford Nottingham NG2 5AN

t: 07738260093 e: will@willaust.co.uk w: www.willaust.co.uk

Client: Ham Polo Club

Project:
Proposed Sand Arena Extension

Drawing title:
Proposed Elevations

Scale(s):	Size: First issue:		Drawn:		
Varies	A1	16.08.22		WA	
Job no:			Drawing no:		Rev:
LTD34			12		Α

PLANNING