



Sources of information

SQUIRE & PARTNERS

3DView-{3D-kh}.dwg Received 04/01/18

APR SERVICES

Topographical Survey.pdf Received 22/09/16

CLOUD 10

Stag Brewery East end 15-09-16.dwg 11263_Stag Brewery_MASTER.dwg Stag Brewery West end 22-09-16 Pt1. Stag Brewery West end 23-09-16.dwg The Ship PH.dwg Jolly Gardeners.dwg Received 11/10/16

EB7 Ltd

Site Photographs Ordnance Survey

The Stag Brewery SW14 7ET London

Lady elizabeth House Window Map

04/10/2019

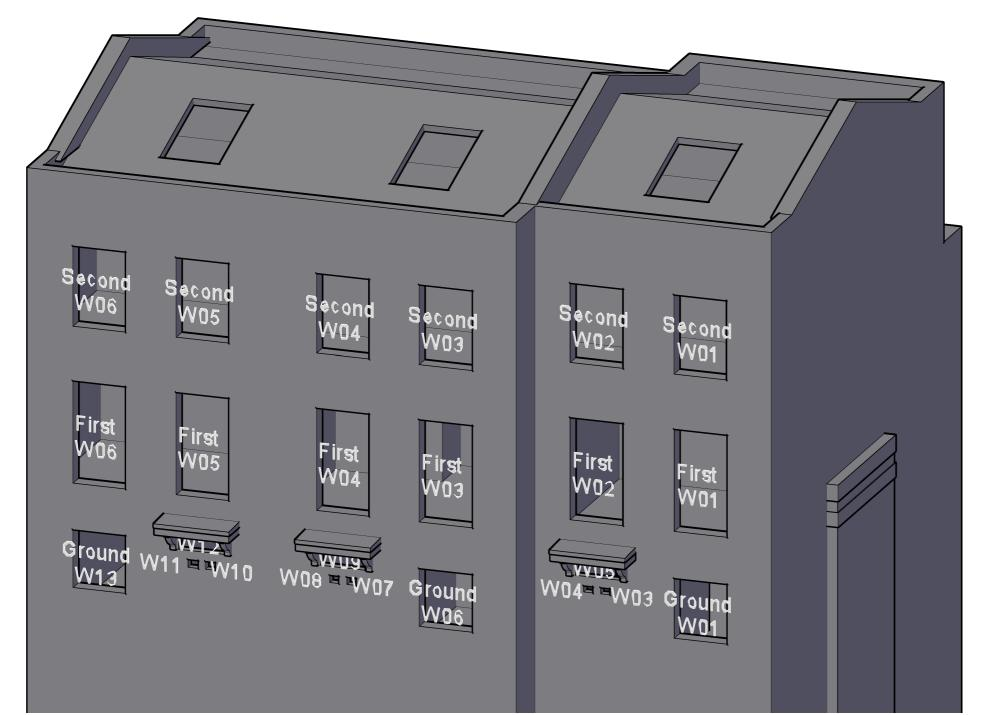
Checked AP Rel no.

Drawing no.

2201-WM14

13







Sources of information

SQUIRE & PARTNERS

3DView-{3D-kh}.dwg Received 04/01/18

APR SERVICES

Topographical Survey.pdf Received 22/09/16

CLOUD 10

Stag Brewery East end 15-09-16.dwg 11263_Stag Brewery_MASTER.dwg Stag Brewery West end 22-09-16 Pt1. dwg Stag Brewery West end 23-09-16.dwg The Ship PH.dwg Jolly Gardeners.dwg Received 11/10/16

EB7 Ltd

Site Photographs Ordnance Survey

Project The Stag Brewery SW14 7ET London

tle 2 to 6 Williams Lane Window Map

Drawn AP Checked -
Date 04/10/2019 Rel no. 13

Drawing no.



Ground Ground

Studio 1B, 63 Webber Street London SE1 0QW T: +44(0)20 7148 6290 E: info@eb7.co.uk W: eb7.co.uk



Sources of information

SQUIRE & PARTNERS

3DView-{3D-kh}.dwg Received 04/01/18

APR SERVICES

Topographical Survey.pdf Received 22/09/16

CLOUD 10

Stag Brewery East end 15-09-16.dwg 11263_Stag Brewery_MASTER.dwg Stag Brewery West end 22-09-16 Pt1. dwg Stag Brewery West end 23-09-16.dwg The Ship PH.dwg Jolly Gardeners.dwg Received 11/10/16

EB7 Ltd

Site Photographs Ordnance Survey

Project The Stag Brewery SW14 7ET London

tle 2 to 6 Williams Lane Window Map

Drawn AP Checked -
Date 04/10/2019 Rel no. 13

Drawing no.





Sources of information

SQUIRE & PARTNERS

3DView-{3D-kh}.dwg Received 04/01/18

APR SERVICES

Topographical Survey.pdf Received 22/09/16

CLOUD 10

Stag Brewery East end 15-09-16.dwg 11263_Stag Brewery_MASTER.dwg Stag Brewery West end 22-09-16 Pt1. dwg Stag Brewery West end 23-09-16.dwg The Ship PH.dwg Jolly Gardeners.dwg Received 11/10/16

EB7 Ltd

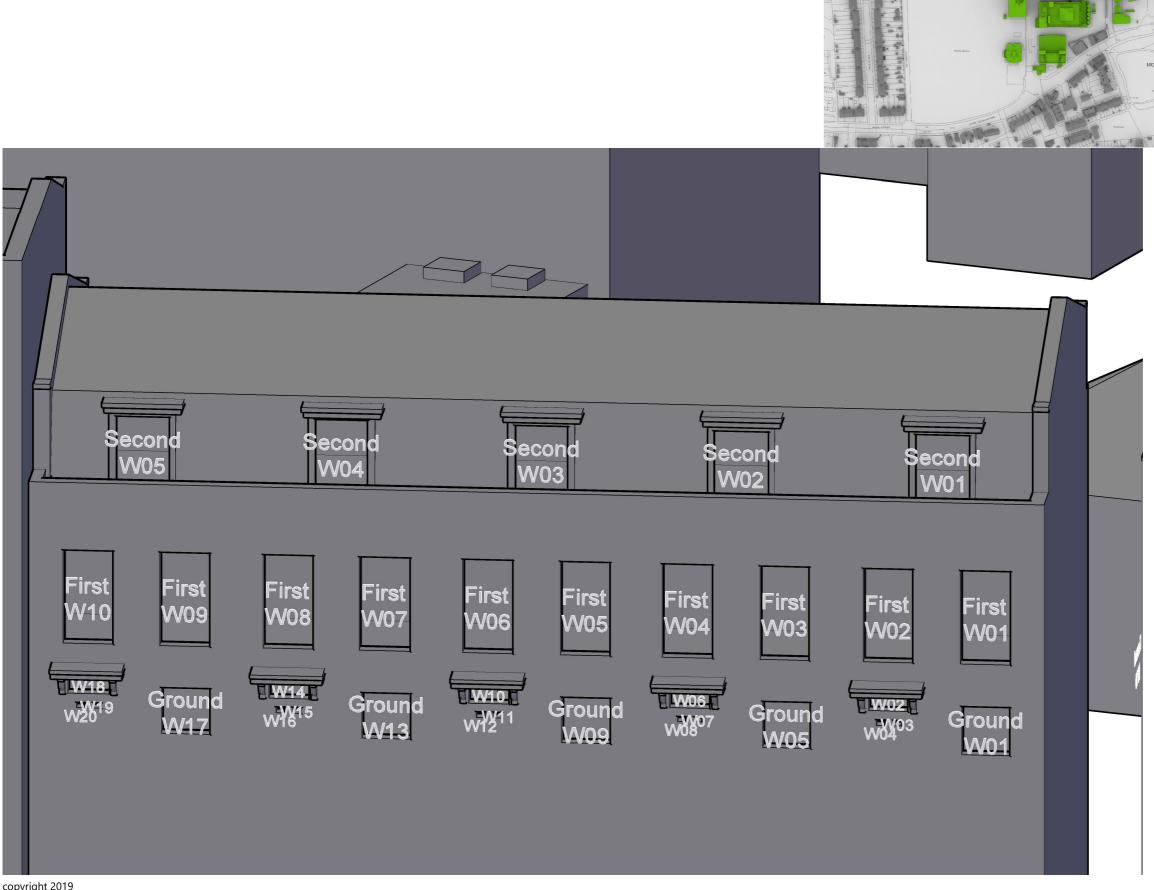
Site Photographs Ordnance Survey

Project The Stag Brewery SW14 7ET London

Title 8-10 Williams Lane Window Map

Drawn AP Checked -
Date 04/10/2019 Rel no. 13

Drawing no.





Sources of information

SQUIRE & PARTNERS

3DView-{3D-kh}.dwg Received 04/01/18

APR SERVICES

Topographical Survey.pdf Received 22/09/16

CLOUD 10

Stag Brewery East end 15-09-16.dwg 11263_Stag Brewery_MASTER.dwg Stag Brewery West end 22-09-16 Pt1. Stag Brewery West end 23-09-16.dwg The Ship PH.dwg Jolly Gardeners.dwg Received 11/10/16

EB7 Ltd

Site Photographs Ordnance Survey

The Stag Brewery SW14 7ET London

12 to 20 Williams Lane Window Map

Checked ΑP Rel no. 04/10/2019 13

Drawing no.







Sources of information

SQUIRE & PARTNERS

3DView-{3D-kh}.dwg Received 04/01/18

APR SERVICES

Topographical Survey.pdf Received 22/09/16

CLOUD 10

Stag Brewery East end 15-09-16.dwg 11263_Stag Brewery_MASTER.dwg Stag Brewery West end 22-09-16 Pt1. dwg Stag Brewery West end 23-09-16.dwg The Ship PH.dwg Jolly Gardeners.dwg Received 11/10/16

EB7 Ltd

Site Photographs Ordnance Survey

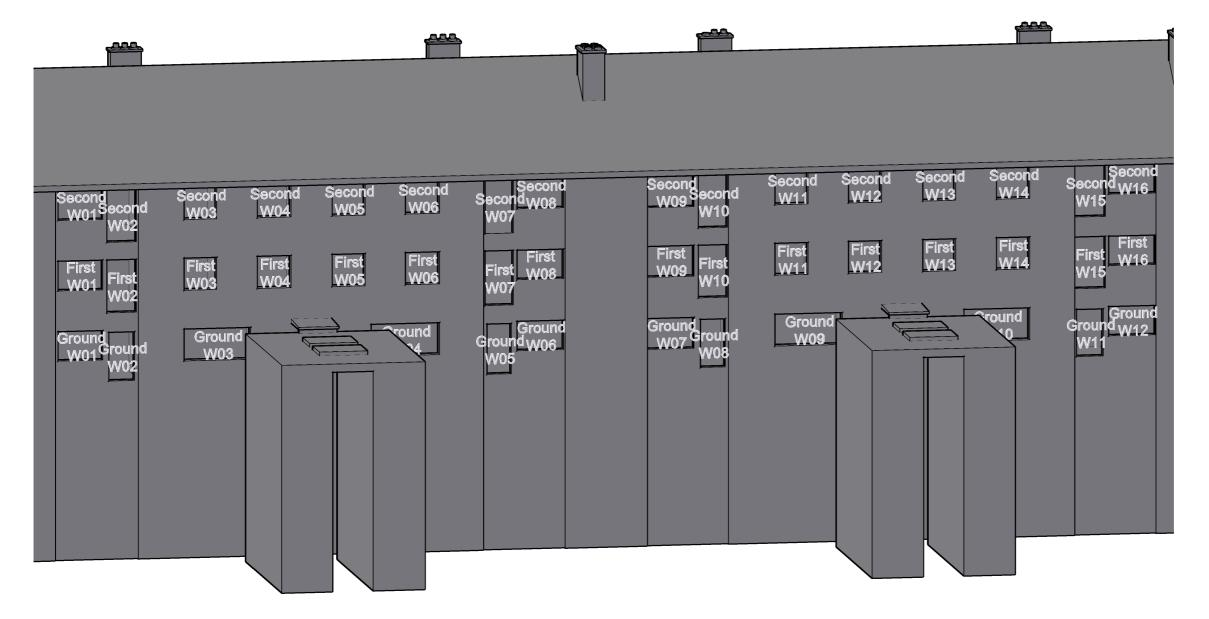
Project The Stag Brewery SW14 7ET London

Title 15 to 21 Watney Road Window Map

Drawn AP Checked -
Date 04/10/2019 Rel no. 13

Drawing no.







Sources of information

SQUIRE & PARTNERS

3DView-{3D-kh}.dwg Received 04/01/18

APR SERVICES

Topographical Survey.pdf Received 22/09/16

CLOUD 10

Stag Brewery East end 15-09-16.dwg 11263_Stag Brewery_MASTER.dwg Stag Brewery West end 22-09-16 Pt1. dwg Stag Brewery West end 23-09-16.dwg The Ship PH.dwg Jolly Gardeners.dwg Received 11/10/16

EB7 Ltd

Site Photographs Ordnance Survey

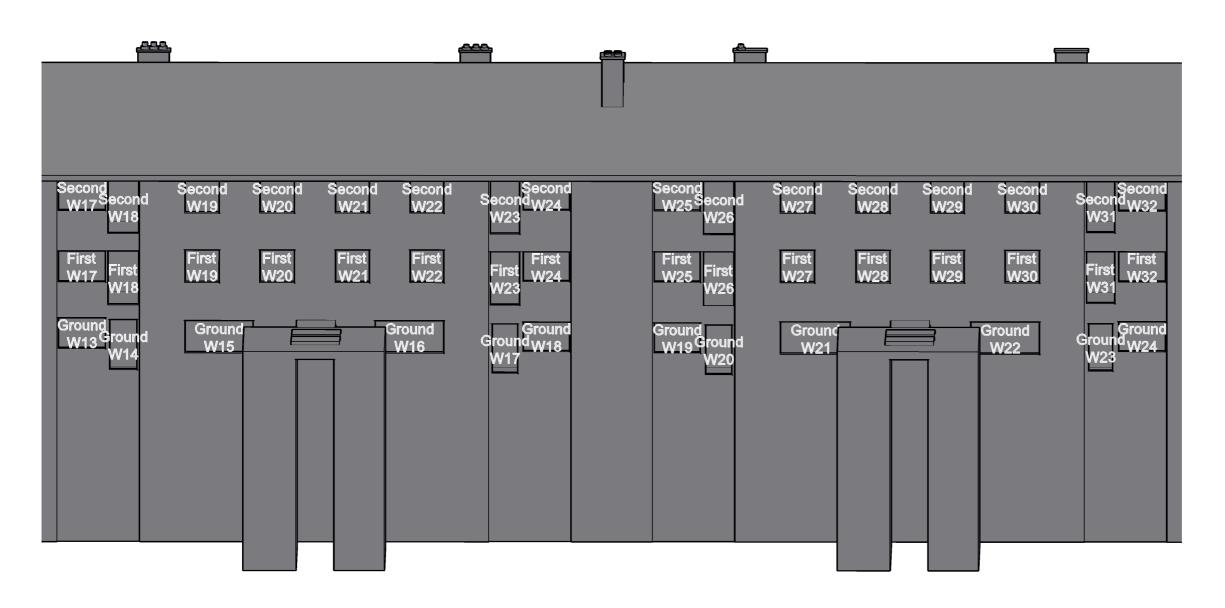
Project The Stag Brewery SW14 7ET London

Title Reid Court Window Map

Drawn AP Checked -Date 04/10/2019 Rel no. 13

Drawing no.







Sources of information

SQUIRE & PARTNERS

3DView-{3D-kh}.dwg Received 04/01/18

APR SERVICES

Topographical Survey.pdf Received 22/09/16

CLOUD 10

Stag Brewery East end 15-09-16.dwg 11263_Stag Brewery_MASTER.dwg Stag Brewery West end 22-09-16 Pt1. dwg Stag Brewery West end 23-09-16.dwg The Ship PH.dwg Jolly Gardeners.dwg Received 11/10/16

EB7 Ltd

Site Photographs Ordnance Survey

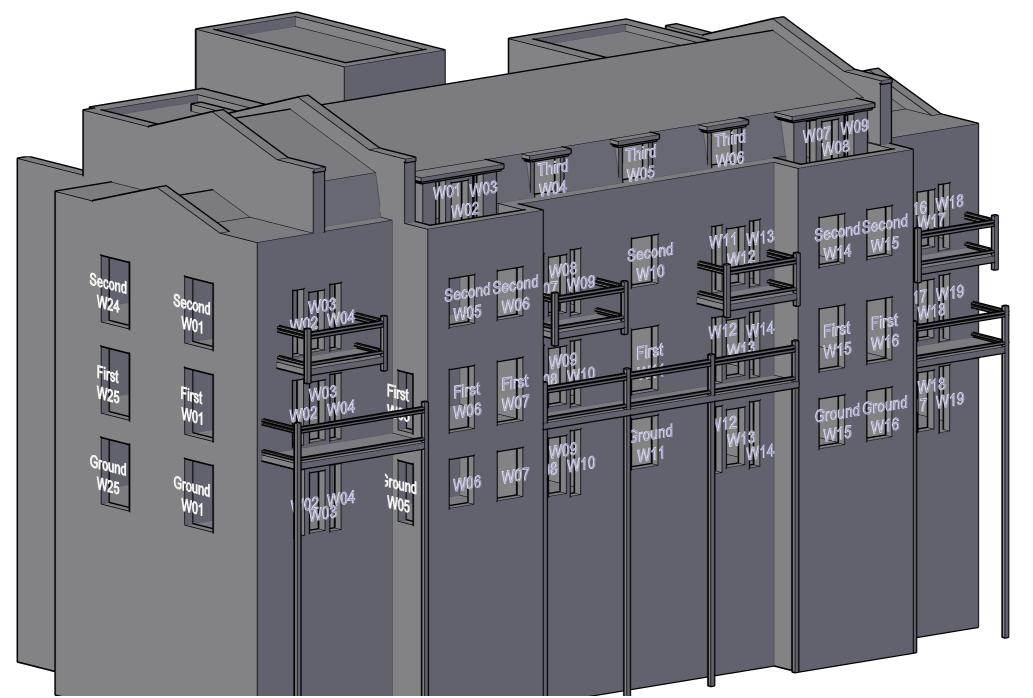
The Stag Brewery SW14 7ET London

Title Reid Court Window Map

Drawn AP Checked -
Date 04/10/2019 Rel no. 13

Drawing no.







Sources of information

SQUIRE & PARTNERS

3DView-{3D-kh}.dwg Received 04/01/18

APR SERVICES

Topographical Survey.pdf Received 22/09/16

CLOUD 10

Stag Brewery East end 15-09-16.dwg 11263_Stag Brewery_MASTER.dwg Stag Brewery West end 22-09-16 Pt1. dwg Stag Brewery West end 23-09-16.dwg The Ship PH.dwg Jolly Gardeners.dwg Received 11/10/16

EB7 Ltd

Site Photographs Ordnance Survey

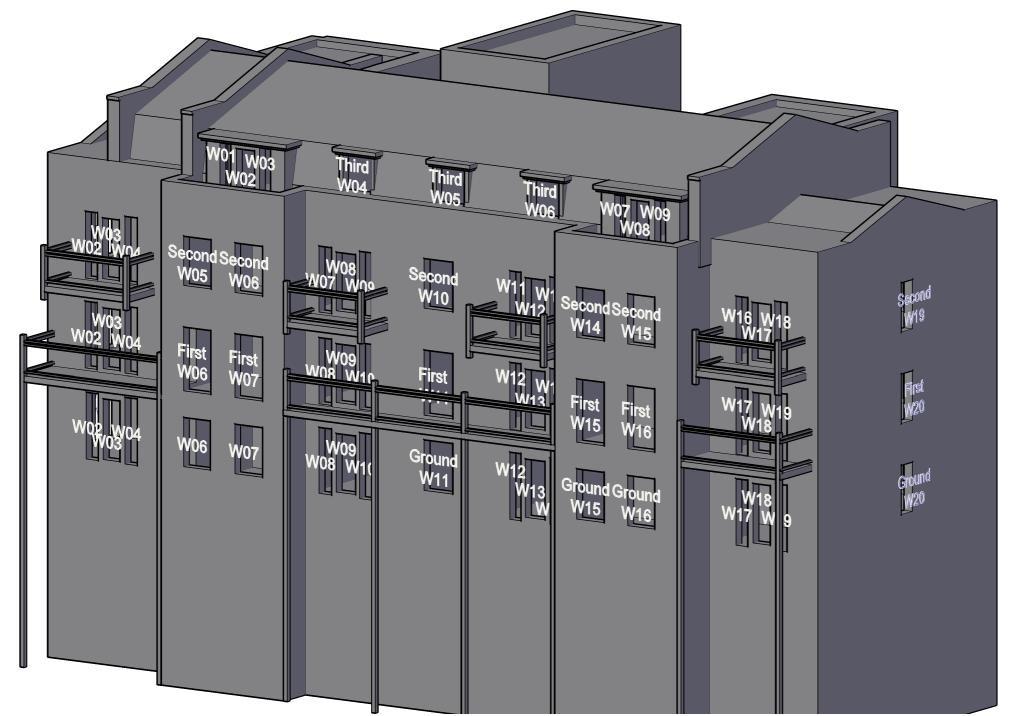
Project The Stag Brewery SW14 7ET London

> e Churchil Court Window Map

Drawn AP Checked -
Date 04/10/2019 Rel no. 13

Drawing no.







Sources of information

SQUIRE & PARTNERS

3DView-{3D-kh}.dwg Received 04/01/18

APR SERVICES

Topographical Survey.pdf Received 22/09/16

CLOUD 10

Stag Brewery East end 15-09-16.dwg 11263_Stag Brewery_MASTER.dwg Stag Brewery West end 22-09-16 Pt1. dwg Stag Brewery West end 23-09-16.dwg The Ship PH.dwg Jolly Gardeners.dwg Received 11/10/16

EB7 Ltd

Site Photographs Ordnance Survey

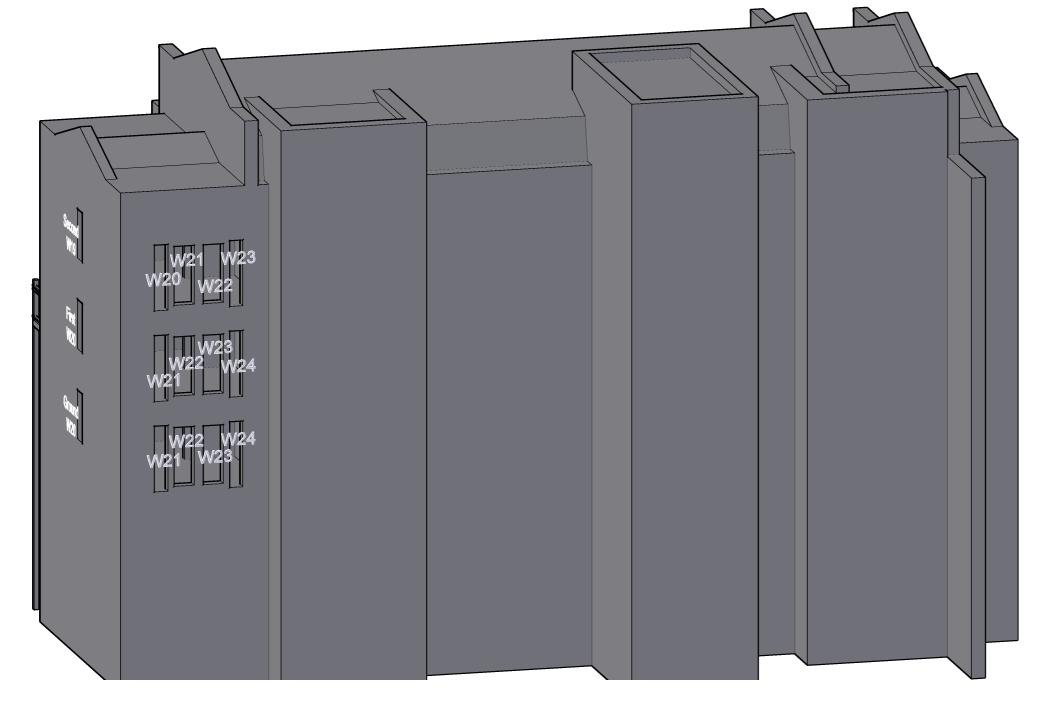
Project The Stag Brewery SW14 7ET London

Churchil Court
Window Map

Drawn AP Checked -
Date 04/10/2019 Rel no. 13

Drawing no.







Sources of information

SQUIRE & PARTNERS

3DView-{3D-kh}.dwg Received 04/01/18

APR SERVICES

Topographical Survey.pdf Received 22/09/16

CLOUD 10

Stag Brewery East end 15-09-16.dwg 11263_Stag Brewery_MASTER.dwg Stag Brewery West end 22-09-16 Pt1. dwg Stag Brewery West end 23-09-16.dwg The Ship PH.dwg Jolly Gardeners.dwg Received 11/10/16

EB7 Ltd

Site Photographs Ordnance Survey

Project The Stag Brewery SW14 7ET London

Churchil Court
Window Map

Drawn AP Checked -Date 04/10/2019 Rel no. 13

Drawing no.





Sources of information

SQUIRE & PARTNERS

3DView-{3D-kh}.dwg Received 04/01/18

APR SERVICES

Topographical Survey.pdf Received 22/09/16

CLOUD 10

Stag Brewery East end 15-09-16.dwg 11263_Stag Brewery_MASTER.dwg Stag Brewery West end 22-09-16 Pt1. dwg Stag Brewery West end 23-09-16.dwg The Ship PH.dwg Jolly Gardeners.dwg Received 11/10/16

EB7 Ltd

Site Photographs Ordnance Survey

The Stag Brewery SW14 7ET London

Jolly Gardeners Window Map

Drawn	AP	Checked		
Date	04/10/2019	Rel no.	13	

Drawing no.







Sources of information

SQUIRE & PARTNERS

3DView-{3D-kh}.dwg Received 04/01/18

APR SERVICES

Topographical Survey.pdf Received 22/09/16

CLOUD 10

Stag Brewery East end 15-09-16.dwg 11263_Stag Brewery_MASTER.dwg Stag Brewery West end 22-09-16 Pt1. dwg Stag Brewery West end 23-09-16.dwg The Ship PH.dwg Jolly Gardeners.dwg Received 11/10/16

EB7 Ltd

Site Photographs Ordnance Survey

Project The Stag Brewery SW14 7ET London

Jolly Gardeners Window Map

Drawn AP Checked -Date 04/10/2019 Rel no. 13

Drawing no.







Sources of information

SQUIRE & PARTNERS

3DView-{3D-kh}.dwg Received 04/01/18

APR SERVICES

Topographical Survey.pdf Received 22/09/16

CLOUD 10

Stag Brewery East end 15-09-16.dwg 11263_Stag Brewery_MASTER.dwg Stag Brewery West end 22-09-16 Pt1. dwg Stag Brewery West end 23-09-16.dwg The Ship PH.dwg Jolly Gardeners.dwg Received 11/10/16

EB7 Ltd

Site Photographs Ordnance Survey

Project The Stag Brewery SW14 7ET London

e The Tapestry Window Map

Drawn AP Checked -Date 04/10/2019 Rel no. 13

Drawing no.







Sources of information

SQUIRE & PARTNERS

3DView-{3D-kh}.dwg Received 04/01/18

APR SERVICES

Topographical Survey.pdf Received 22/09/16

CLOUD 10

Stag Brewery East end 15-09-16.dwg 11263_Stag Brewery_MASTER.dwg Stag Brewery West end 22-09-16 Pt1. dwg Stag Brewery West end 23-09-16.dwg The Ship PH.dwg Jolly Gardeners.dwg Received 11/10/16

EB7 Ltd

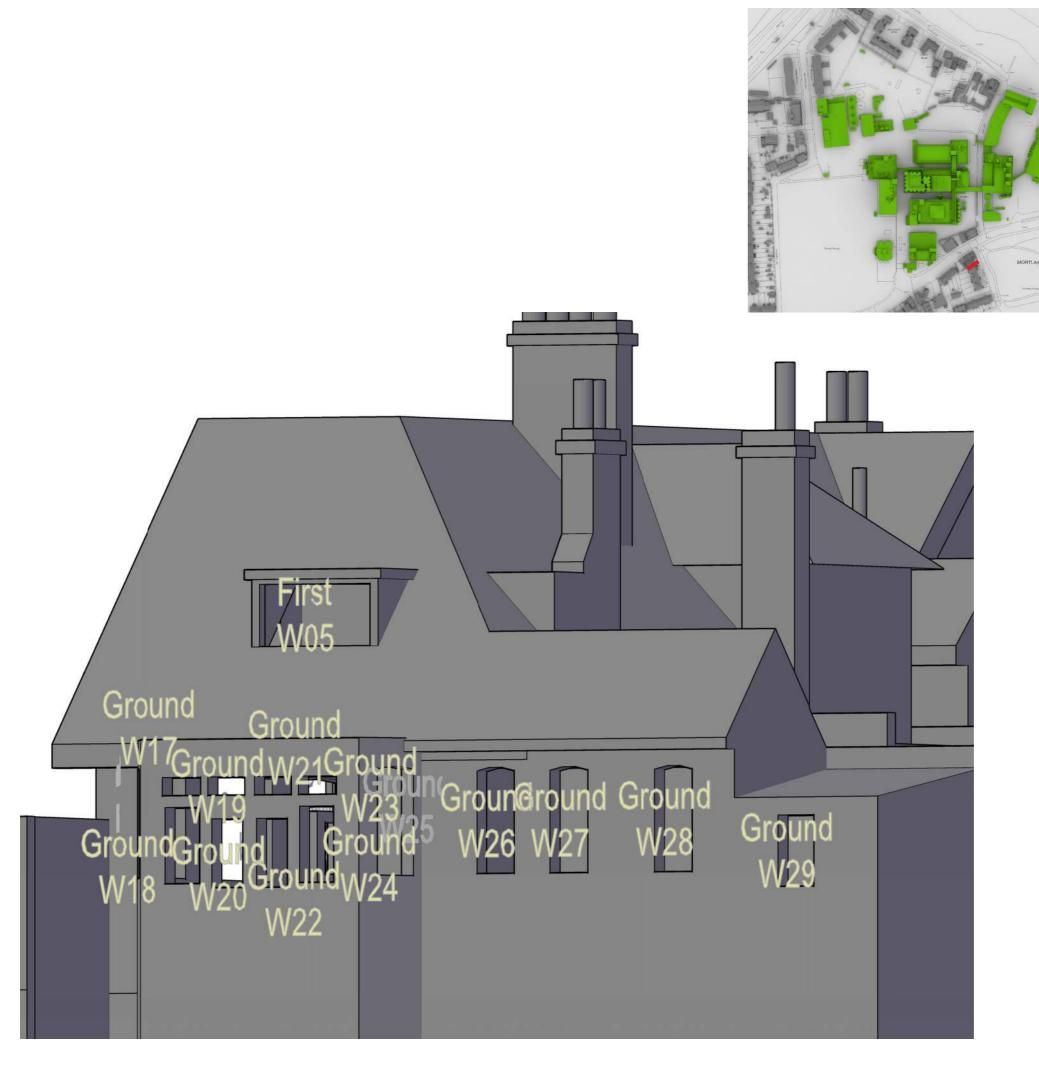
Site Photographs Ordnance Survey

Project The Stag Brewery SW14 7ET London

The Tapestry
Window Map

Drawn AP Checked -
Date 04/10/2019 Rel no. 13

Drawing no.





Sources of information

SQUIRE & PARTNERS

3DView-{3D-kh}.dwg Received 04/01/18

APR SERVICES

Topographical Survey.pdf Received 22/09/16

CLOUD 10

Stag Brewery East end 15-09-16.dwg 11263_Stag Brewery_MASTER.dwg Stag Brewery West end 22-09-16 Pt1. dwg Stag Brewery West end 23-09-16.dwg The Ship PH.dwg Jolly Gardeners.dwg Received 11/10/16

EB7 Ltd

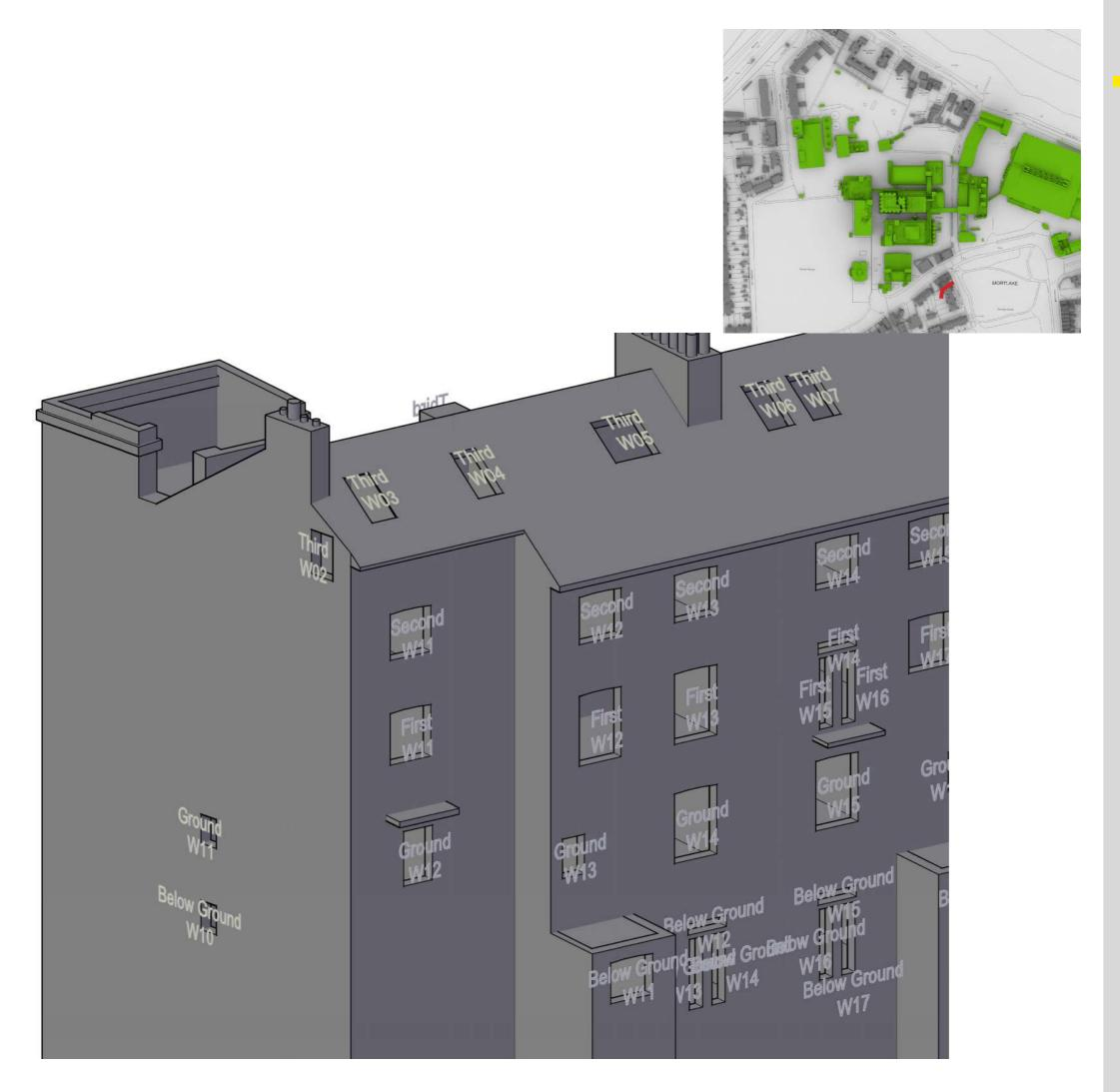
Site Photographs Ordnance Survey

Project	The Stag Brewery SW14 7ET
	London

The Tapestry
Window Map

Drawn	AP	Checked		
Date	04/10/2019	Rel no.	13	

Drawing no.





Sources of information

SQUIRE & PARTNERS

3DView-{3D-kh}.dwg Received 04/01/18

APR SERVICES

Topographical Survey.pdf Received 22/09/16

CLOUD 10

Stag Brewery East end 15-09-16.dwg 11263_Stag Brewery_MASTER.dwg Stag Brewery West end 22-09-16 Pt1. dwg Stag Brewery West end 23-09-16.dwg The Ship PH.dwg Jolly Gardeners.dwg Received 11/10/16

EB7 Ltd

Site Photographs Ordnance Survey

Project The Stag Brewery SW14 7ET London

1-10 Cromwell Place Window Map

Drawn AP Checked -Date 04/10/2019 Rel no. 13

Drawing no.





Sources of information

SQUIRE & PARTNERS

3DView-{3D-kh}.dwg Received 04/01/18

APR SERVICES

Topographical Survey.pdf Received 22/09/16

CLOUD 10

Stag Brewery East end 15-09-16.dwg 11263_Stag Brewery_MASTER.dwg Stag Brewery West end 22-09-16 Pt1. dwg Stag Brewery West end 23-09-16.dwg The Ship PH.dwg Jolly Gardeners.dwg Received 11/10/16

EB7 Ltd

Site Photographs Ordnance Survey

1-10 Cromwell Place Window Map

Drawn	AP	Checked	
Date	04/10/2019	Rel no.	13

Drawing no.







Sources of information

SQUIRE & PARTNERS

3DView-{3D-kh}.dwg Received 04/01/18

APR SERVICES

Topographical Survey.pdf Received 22/09/16

CLOUD 10

Stag Brewery East end 15-09-16.dwg 11263_Stag Brewery_MASTER.dwg Stag Brewery West end 22-09-16 Pt1. dwg Stag Brewery West end 23-09-16.dwg The Ship PH.dwg Jolly Gardeners.dwg Received 11/10/16

EB7 Ltd

Site Photographs Ordnance Survey

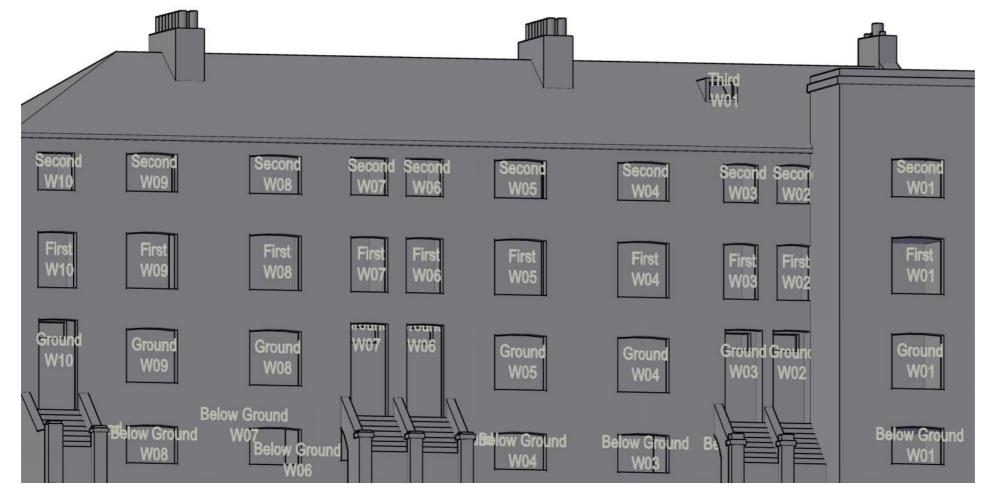
Project The Stag Brewery SW14 7ET London

> 1-10 Cromwell Place Window Map

Drawn AP Checked -Date 04/10/2019 Rel no. 13

Drawing no.







Sources of information

SQUIRE & PARTNERS

3DView-{3D-kh}.dwg Received 04/01/18

APR SERVICES

Topographical Survey.pdf Received 22/09/16

CLOUD 10

Stag Brewery East end 15-09-16.dwg 11263_Stag Brewery_MASTER.dwg Stag Brewery West end 22-09-16 Pt1. dwg Stag Brewery West end 23-09-16.dwg The Ship PH.dwg Jolly Gardeners.dwg Received 11/10/16

EB7 Ltd

Site Photographs Ordnance Survey

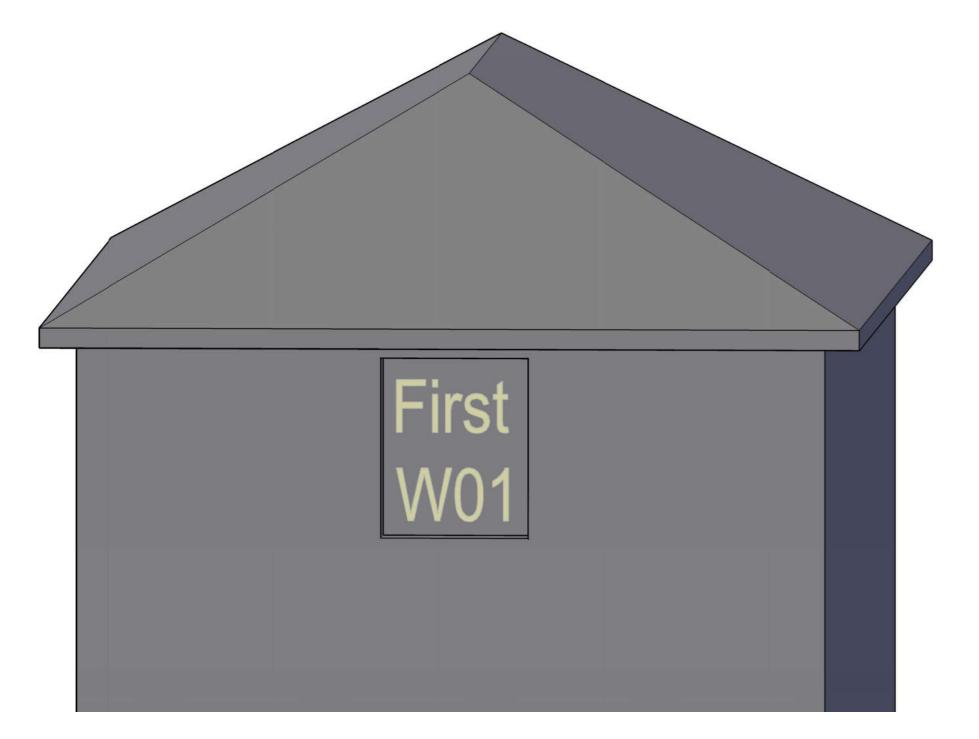
Project The Stag Brewery SW14 7ET London

tle 1-10 Cromwell Place Window Map

Drawn AP Checked --Date 04/10/2019 Rel no. 13

Drawing no.







Sources of information

SQUIRE & PARTNERS

3DView-{3D-kh}.dwg Received 04/01/18

APR SERVICES

Topographical Survey.pdf Received 22/09/16

CLOUD 10

Stag Brewery East end 15-09-16.dwg 11263_Stag Brewery_MASTER.dwg Stag Brewery West end 22-09-16 Pt1. dwg Stag Brewery West end 23-09-16.dwg The Ship PH.dwg Jolly Gardeners.dwg Received 11/10/16

EB7 Ltd

Site Photographs Ordnance Survey

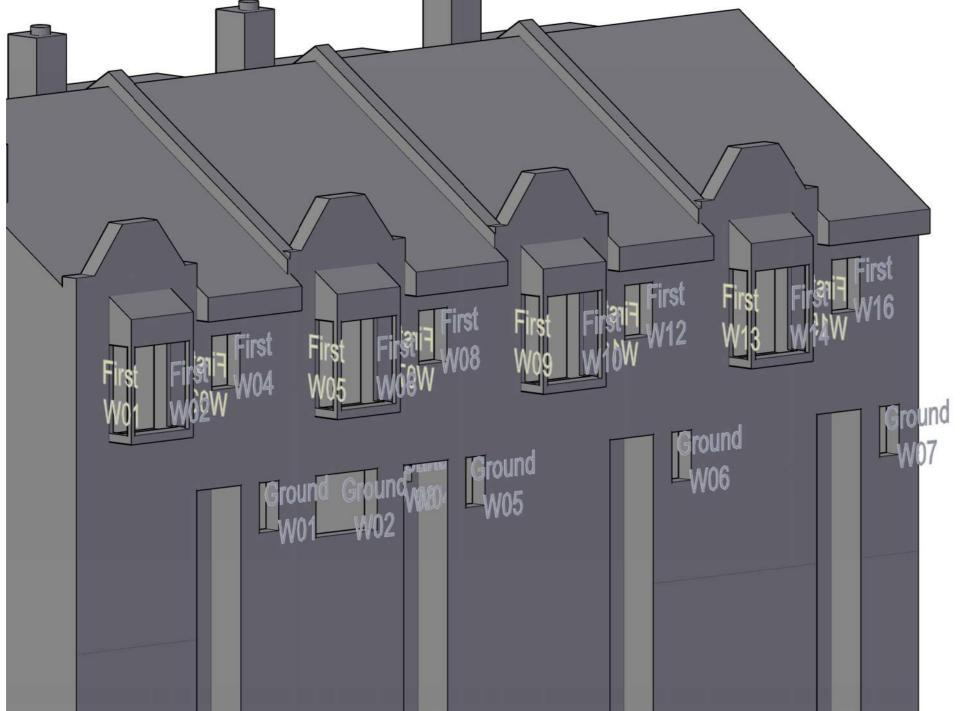
Project The Stag Brewery SW14 7ET London

> 22 Cromwell Place Window Map

Drawn AP Checked --Date 04/10/2019 Rel no. 13

Drawing no.







Sources of information

SQUIRE & PARTNERS

3DView-{3D-kh}.dwg Received 04/01/18

APR SERVICES

Topographical Survey.pdf Received 22/09/16

CLOUD 10

Stag Brewery East end 15-09-16.dwg 11263_Stag Brewery_MASTER.dwg Stag Brewery West end 22-09-16 Pt1. dwg Stag Brewery West end 23-09-16.dwg The Ship PH.dwg Jolly Gardeners.dwg Received 11/10/16

EB7 Ltd

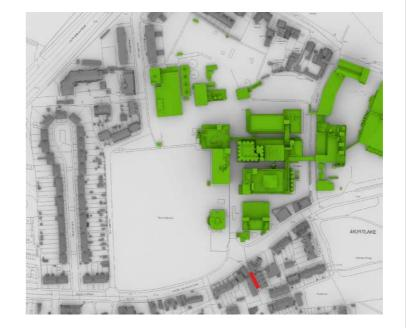
Site Photographs Ordnance Survey

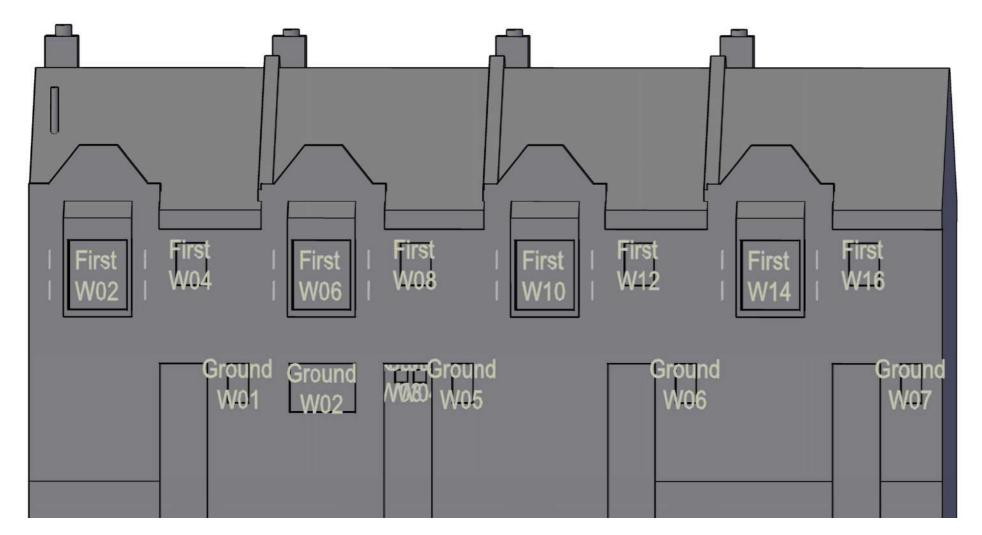
Project The Stag Brewery SW14 7ET London

3-9 Waldeck Road Window Map

Drawn AP Checked -Date 04/10/2019 Rel no. 13

Drawing no.







Sources of information

SQUIRE & PARTNERS

3DView-{3D-kh}.dwg Received 04/01/18

APR SERVICES

Topographical Survey.pdf Received 22/09/16

CLOUD 10

Stag Brewery East end 15-09-16.dwg 11263_Stag Brewery_MASTER.dwg Stag Brewery West end 22-09-16 Pt1. dwg Stag Brewery West end 23-09-16.dwg The Ship PH.dwg Jolly Gardeners.dwg Received 11/10/16

EB7 Ltd

Site Photographs Ordnance Survey

The Stag Brewery
SW14 7ET
London

3-9 Waldeck Road Window Map

Drawn AP Checked -
Date 04/10/2019 Rel no. 13

Drawing no.







Sources of information

SQUIRE & PARTNERS

3DView-{3D-kh}.dwg Received 04/01/18

APR SERVICES

Topographical Survey.pdf Received 22/09/16

CLOUD 10

Stag Brewery East end 15-09-16.dwg 11263_Stag Brewery_MASTER.dwg Stag Brewery West end 22-09-16 Pt1. dwg Stag Brewery West end 23-09-16.dwg The Ship PH.dwg Jolly Gardeners.dwg Received 11/10/16

EB7 Ltd

Site Photographs Ordnance Survey

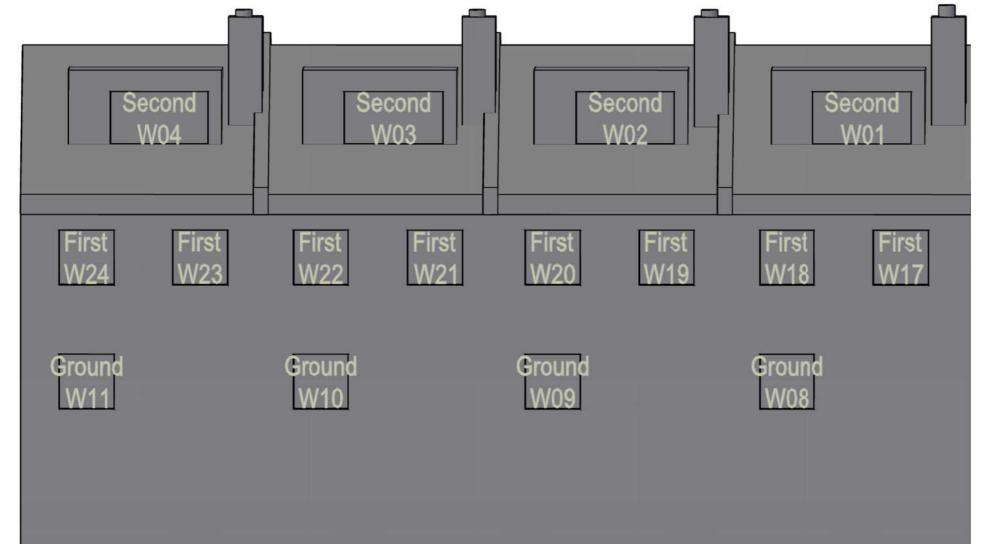
Project The Stag Brewery SW14 7ET London

3-9 Waldeck Road Window Map

Drawn AP Checked -Date 04/10/2019 Rel no. 13

Drawing no.







Sources of information

SQUIRE & PARTNERS

3DView-{3D-kh}.dwg Received 04/01/18

APR SERVICES

Topographical Survey.pdf Received 22/09/16

CLOUD 10

Stag Brewery East end 15-09-16.dwg 11263_Stag Brewery_MASTER.dwg Stag Brewery West end 22-09-16 Pt1. dwg Stag Brewery West end 23-09-16.dwg The Ship PH.dwg Jolly Gardeners.dwg Received 11/10/16

EB7 Ltd

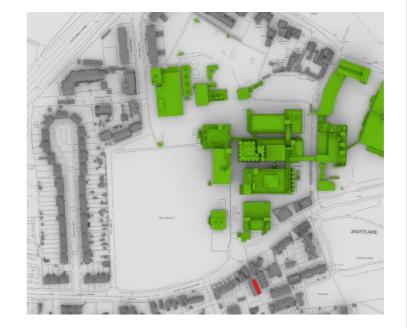
Site Photographs Ordnance Survey

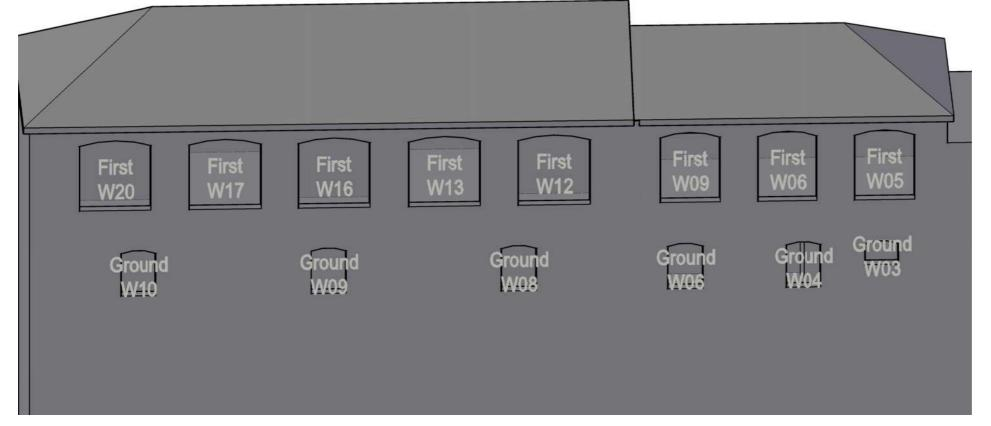
Project	The Stag Brewery SW14 7ET London

tle 3-9 Waldeck Road Window Map

Drawn	AP	Checked	
Date	04/10/2019	Rel no.	13

Drawing no.







Sources of information

SQUIRE & PARTNERS

3DView-{3D-kh}.dwg Received 04/01/18

APR SERVICES

Topographical Survey.pdf Received 22/09/16

CLOUD 10

Stag Brewery East end 15-09-16.dwg 11263_Stag Brewery_MASTER.dwg Stag Brewery West end 22-09-16 Pt1. dwg Stag Brewery West end 23-09-16.dwg The Ship PH.dwg Jolly Gardeners.dwg Received 11/10/16

EB7 Ltd

Site Photographs Ordnance Survey

Project The Stag Brewery SW14 7ET London

2-10 Waldeck Road Window Map

Drawn AP Checked -
Date 04/10/2019 Rel no. 13

Drawing no.







Sources of information

SQUIRE & PARTNERS

3DView-{3D-kh}.dwg Received 04/01/18

APR SERVICES

Topographical Survey.pdf Received 22/09/16

CLOUD 10

Stag Brewery East end 15-09-16.dwg 11263_Stag Brewery_MASTER.dwg Stag Brewery West end 22-09-16 Pt1. dwg Stag Brewery West end 23-09-16.dwg The Ship PH.dwg Jolly Gardeners.dwg Received 11/10/16

EB7 Ltd

Site Photographs Ordnance Survey

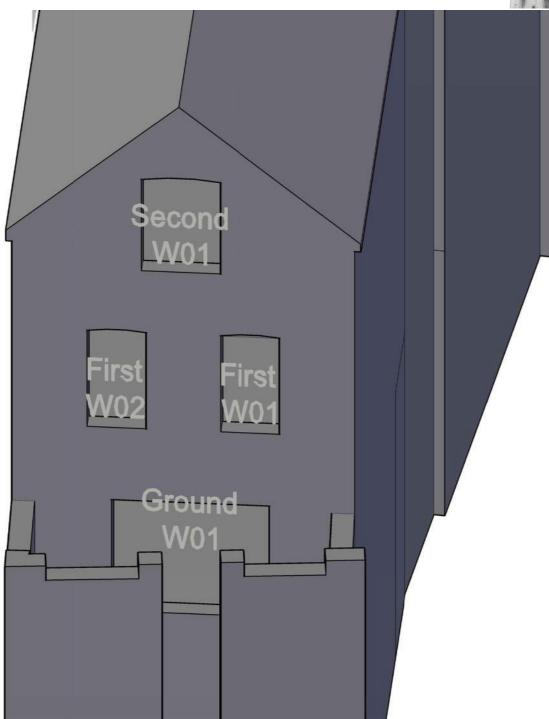
Project The Stag Brewery SW14 7ET London

> le 2-10 Waldeck Road Window Map

Drawn AP Checked -
Date 04/10/2019 Rel no. 13

Drawing no.







Sources of information

SQUIRE & PARTNERS

3DView-{3D-kh}.dwg Received 04/01/18

APR SERVICES

Topographical Survey.pdf Received 22/09/16

CLOUD 10

Stag Brewery East end 15-09-16.dwg 11263_Stag Brewery_MASTER.dwg Stag Brewery West end 22-09-16 Pt1. dwg Stag Brewery West end 23-09-16.dwg The Ship PH.dwg Jolly Gardeners.dwg Received 11/10/16

EB7 Ltd

Site Photographs Ordnance Survey

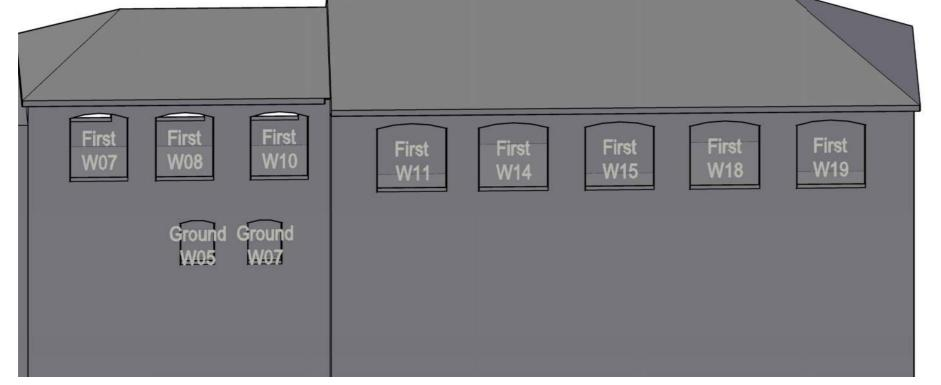
Project The Stag Brewery SW14 7ET London

> 2-10 Waldeck Road Window Map

Drawn AP Checked -
Date 04/10/2019 Rel no. 13

Drawing no.







Sources of information

SQUIRE & PARTNERS

3DView-{3D-kh}.dwg Received 04/01/18

APR SERVICES

Topographical Survey.pdf Received 22/09/16

CLOUD 10

Stag Brewery East end 15-09-16.dwg 11263_Stag Brewery_MASTER.dwg Stag Brewery West end 22-09-16 Pt1. dwg Stag Brewery West end 23-09-16.dwg The Ship PH.dwg Jolly Gardeners.dwg Received 11/10/16

EB7 Ltd

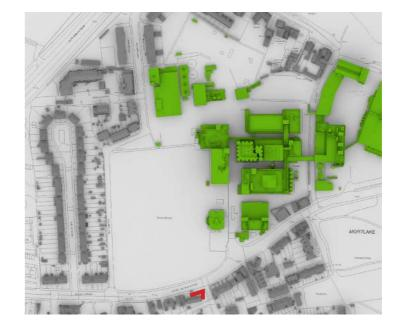
Site Photographs Ordnance Survey

Project The Stag Brewery SW14 7ET London

> 2-10 Waldeck Road Window Map

Drawn AP Checked -
Date 04/10/2019 Rel no. 13

Drawing no.







Sources of information

SQUIRE & PARTNERS

3DView-{3D-kh}.dwg Received 04/01/18

APR SERVICES

Topographical Survey.pdf Received 22/09/16

CLOUD 10

Stag Brewery East end 15-09-16.dwg 11263_Stag Brewery_MASTER.dwg Stag Brewery West end 22-09-16 Pt1. dwg Stag Brewery West end 23-09-16.dwg The Ship PH.dwg Jolly Gardeners.dwg Received 11/10/16

EB7 Ltd

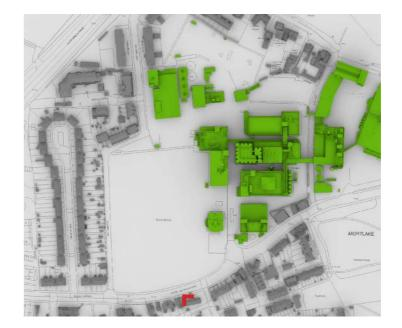
Site Photographs Ordnance Survey

Project The Stag Brewery SW14 7ET London

Title 51a-55 Lower Richmond Road Window Map

Drawn AP Checked -Date 04/10/2019 Rel no. 13

Drawing no.







Sources of information

SQUIRE & PARTNERS

3DView-{3D-kh}.dwg Received 04/01/18

APR SERVICES

Topographical Survey.pdf Received 22/09/16

CLOUD 10

Stag Brewery East end 15-09-16.dwg 11263_Stag Brewery_MASTER.dwg Stag Brewery West end 22-09-16 Pt1. dwg Stag Brewery West end 23-09-16.dwg The Ship PH.dwg Jolly Gardeners.dwg Received 11/10/16

EB7 Ltd

Site Photographs Ordnance Survey

Project	The Stag Brewery SW14 7ET London	
	LOTIGOTI	

ttle 51a-55 Lower Richmond Road Window Map

Drawn	AP	Checked		
Date	04/10/2019	Rel no.	13	

Drawing no.







Sources of information

SQUIRE & PARTNERS

3DView-{3D-kh}.dwg Received 04/01/18

APR SERVICES

Topographical Survey.pdf Received 22/09/16

CLOUD 10

Stag Brewery East end 15-09-16.dwg 11263_Stag Brewery_MASTER.dwg Stag Brewery West end 22-09-16 Pt1. dwg Stag Brewery West end 23-09-16.dwg The Ship PH.dwg Jolly Gardeners.dwg Received 11/10/16

EB7 Ltd

Site Photographs Ordnance Survey

Project The Stag Brewery SW14 7ET London

> le 61-63 Lower Richmond Road Window Map

Drawn AP Checked -
Date 04/10/2019 Rel no. 13

Drawing no.







Sources of information

SQUIRE & PARTNERS

3DView-{3D-kh}.dwg Received 04/01/18

APR SERVICES

Topographical Survey.pdf Received 22/09/16

CLOUD 10

Stag Brewery East end 15-09-16.dwg 11263_Stag Brewery_MASTER.dwg Stag Brewery West end 22-09-16 Pt1. dwg Stag Brewery West end 23-09-16.dwg The Ship PH.dwg Jolly Gardeners.dwg Received 11/10/16

EB7 Ltd

Site Photographs Ordnance Survey

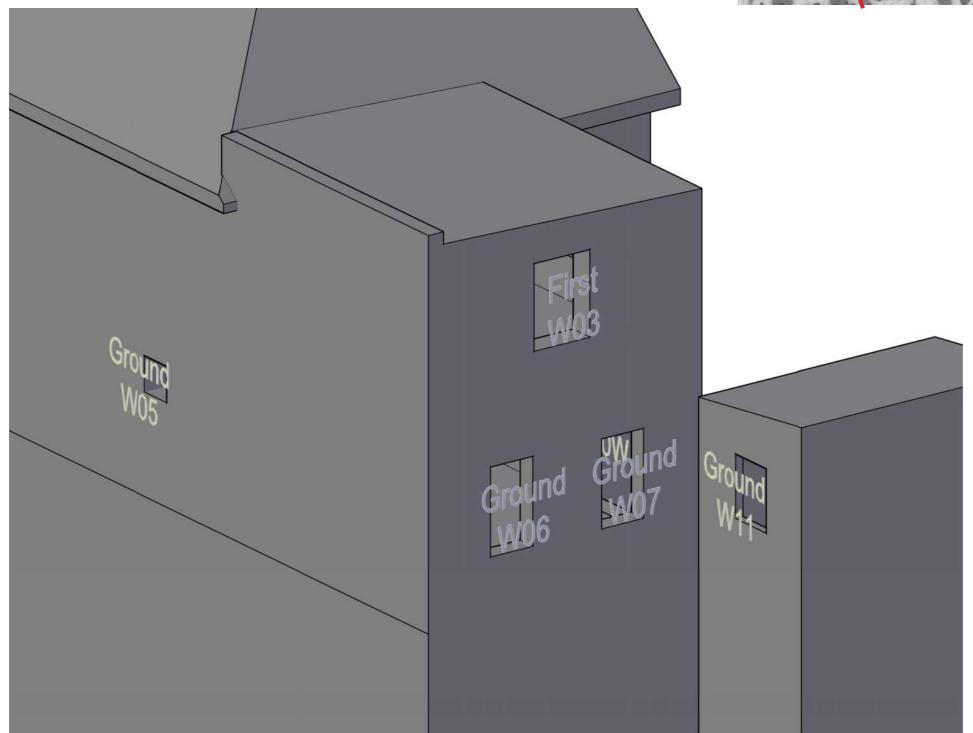
Project The Stag Brewery SW14 7ET London

61-63 Lower Richmond Road Window Map

Drawn AP Checked -
Date 04/10/2019 Rel no. 13

Drawing no.







Sources of information

SQUIRE & PARTNERS

3DView-{3D-kh}.dwg Received 04/01/18

APR SERVICES

Topographical Survey.pdf Received 22/09/16

CLOUD 10

Stag Brewery East end 15-09-16.dwg 11263_Stag Brewery_MASTER.dwg Stag Brewery West end 22-09-16 Pt1. dwg Stag Brewery West end 23-09-16.dwg The Ship PH.dwg Jolly Gardeners.dwg Received 11/10/16

EB7 Ltd

Site Photographs Ordnance Survey

Project The Stag Brewery SW14 7ET London

> 67 Lower Richmond Road Window Map

Drawn AP Checked -Date 04/10/2019 Rel no. 13

Drawing no.







Sources of information

SQUIRE & PARTNERS

3DView-{3D-kh}.dwg Received 04/01/18

APR SERVICES

Topographical Survey.pdf Received 22/09/16

CLOUD 10

Stag Brewery East end 15-09-16.dwg 11263_Stag Brewery_MASTER.dwg Stag Brewery West end 22-09-16 Pt1. dwg Stag Brewery West end 23-09-16.dwg The Ship PH.dwg Jolly Gardeners.dwg Received 11/10/16

EB7 Ltd

Site Photographs Ordnance Survey

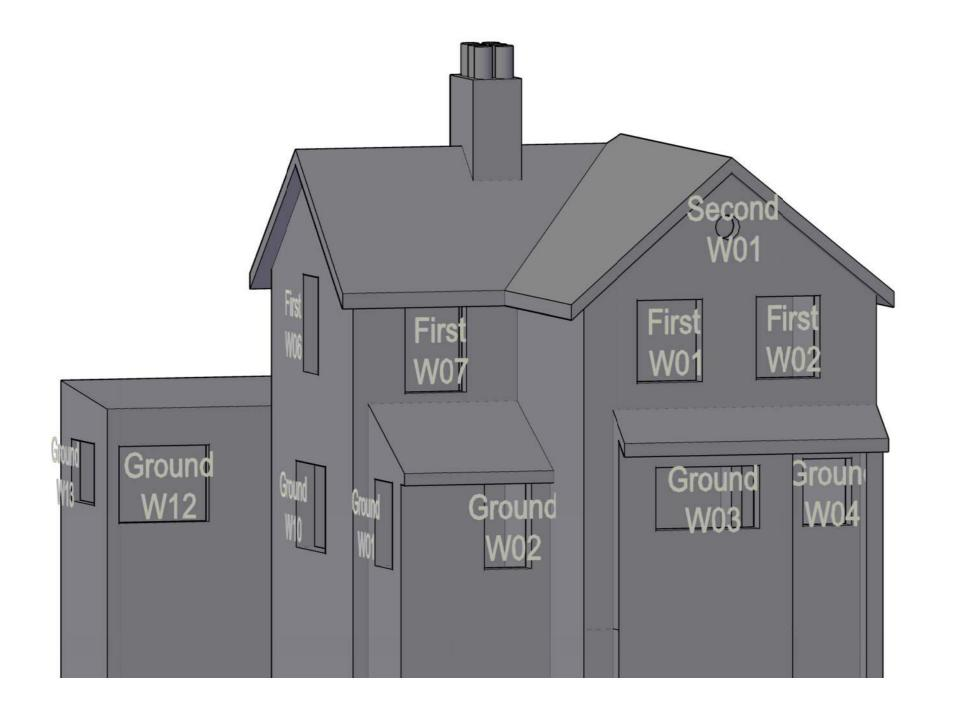
Project The Stag Brewery SW14 7ET London

> 67 Lower Richmond Road Window Map

Drawn AP Checked -
Date 04/10/2019 Rel no. 13

Drawing no.







Sources of information

SQUIRE & PARTNERS

3DView-{3D-kh}.dwg Received 04/01/18

APR SERVICES

Topographical Survey.pdf Received 22/09/16

CLOUD 10

Stag Brewery East end 15-09-16.dwg 11263_Stag Brewery_MASTER.dwg Stag Brewery West end 22-09-16 Pt1. dwg Stag Brewery West end 23-09-16.dwg The Ship PH.dwg Jolly Gardeners.dwg Received 11/10/16

EB7 Ltd

Site Photographs Ordnance Survey

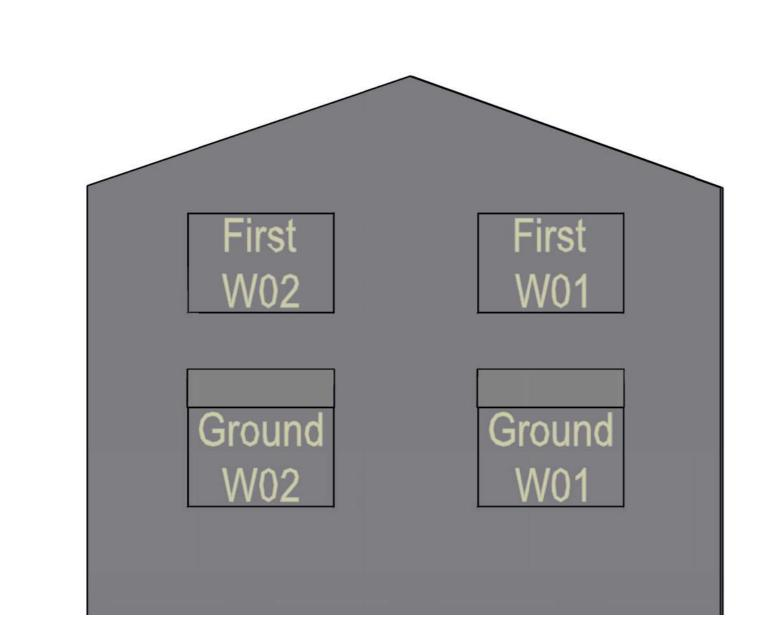
Project The Stag Brewery SW14 7ET London

Title 67 Lower Richmond Road Window Map

Drawn AP Checked -Date 04/10/2019 Rel no. 13

Drawing no.







Sources of information

SQUIRE & PARTNERS

3DView-{3D-kh}.dwg Received 04/01/18

APR SERVICES

Topographical Survey.pdf Received 22/09/16

CLOUD 10

Stag Brewery East end 15-09-16.dwg 11263_Stag Brewery_MASTER.dwg Stag Brewery West end 22-09-16 Pt1. dwg Stag Brewery West end 23-09-16.dwg The Ship PH.dwg Jolly Gardeners.dwg Received 11/10/16

EB7 Ltd

Site Photographs Ordnance Survey

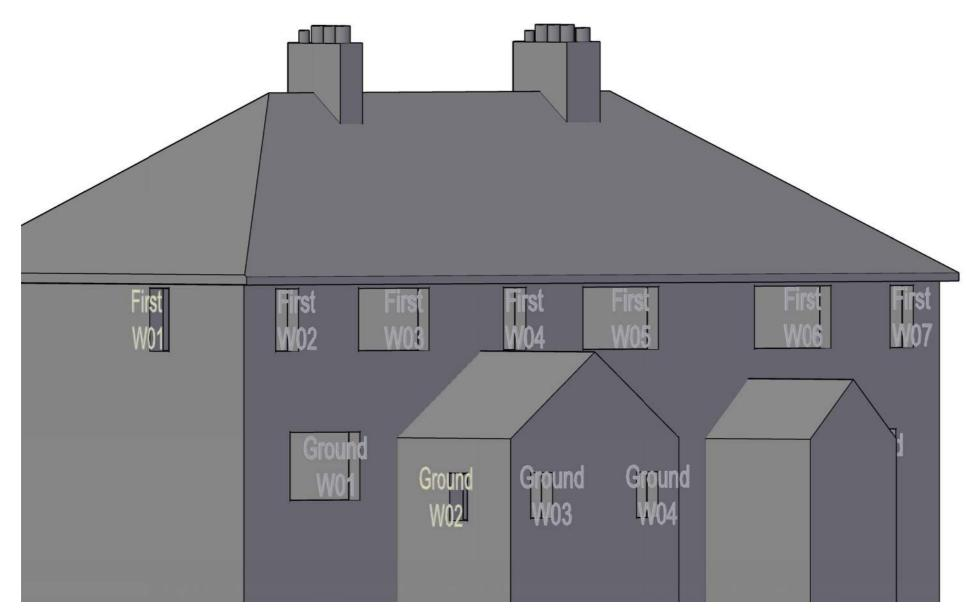
Project The Stag Brewery SW14 7ET London

> 17-18 Lamgdon Place Window Map

Drawn AP Checked -Date 04/10/2019 Rel no. 13

Drawing no.







Sources of information

SQUIRE & PARTNERS

3DView-{3D-kh}.dwg Received 04/01/18

APR SERVICES

Topographical Survey.pdf Received 22/09/16

CLOUD 10

Stag Brewery East end 15-09-16.dwg 11263_Stag Brewery_MASTER.dwg Stag Brewery West end 22-09-16 Pt1. dwg Stag Brewery West end 23-09-16.dwg The Ship PH.dwg Jolly Gardeners.dwg Received 11/10/16

EB7 Ltd

Site Photographs Ordnance Survey

The Stag Brewery SW14 7ET London

> 1-3 Watney Road Window Map

Drawn AP Checked -Date 04/10/2019 Rel no. 13

Drawing no.







Sources of information

SQUIRE & PARTNERS

3DView-{3D-kh}.dwg Received 04/01/18

APR SERVICES

Topographical Survey.pdf Received 22/09/16

CLOUD 10

Stag Brewery East end 15-09-16.dwg 11263_Stag Brewery_MASTER.dwg Stag Brewery West end 22-09-16 Pt1. dwg Stag Brewery West end 23-09-16.dwg The Ship PH.dwg Jolly Gardeners.dwg Received 11/10/16

EB7 Ltd

Site Photographs Ordnance Survey

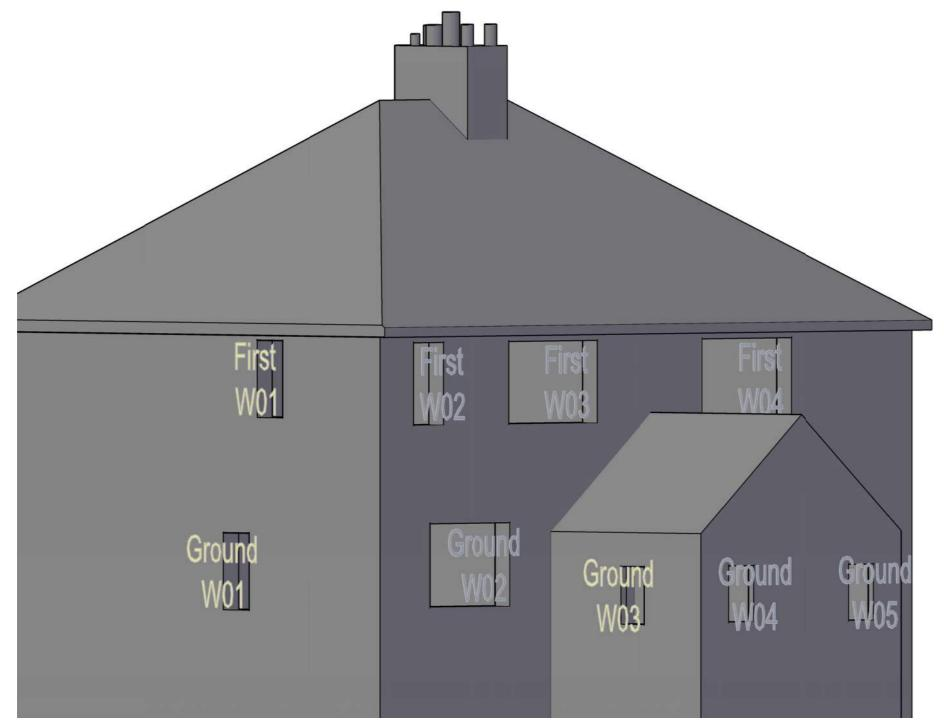
Project The Stag Brewery SW14 7ET London

> 1-3 Watney Road Window Map

Drawn AP Checked -Date 04/10/2019 Rel no. 13

Drawing no.







Sources of information

SQUIRE & PARTNERS

3DView-{3D-kh}.dwg Received 04/01/18

APR SERVICES

Topographical Survey.pdf Received 22/09/16

CLOUD 10

Stag Brewery East end 15-09-16.dwg 11263_Stag Brewery_MASTER.dwg Stag Brewery West end 22-09-16 Pt1. dwg Stag Brewery West end 23-09-16.dwg The Ship PH.dwg Jolly Gardeners.dwg Received 11/10/16

EB7 Ltd

Site Photographs Ordnance Survey

Project The Stag Brewery SW14 7ET London

> 4-5 Watney Road Window Map

Drawn AP Checked -Date 04/10/2019 Rel no. 13

Drawing no.